



# SAFEGUARDS IMPLEMENTATION AND MONITORING REPORT

## ASUNAFO – ASUTIFI HIA

CLIMATE CHANGE DIRECTORATE

#### Contents

1.0 INTROD	DUCTION	8
1.1 Back	groundground	8
2.0 GENERA	AL DESCRIPTION OF ASUNAFO - ASUTIFI HIA	12
2.1 Basic	Administration	12
2.2 Socio	o-economic, geographic and environmental profile	14
2.2.1	Asunafo North Municipality	14
2.2.2	Asunafo South District	16
2.2.3	Asutifi North District	17
2.2.4	Asutifi South District	18
2.3 Lar	nd cover Dynamics of the Asunafo-Asutifi HIA	19
2.4 Tra	aditional structures	20
2.5 Set	ttlement pattern, livelihoods and markets	21
2.6 Co	coa Districts and Cocoa Health and Extension Division Programs	27
2.7 Foi	rests, biodiversity, & threats	29
2.8 Hy	drology and water quality assessment of the HIA	32
2.9 Eco	ologically and Culturally Sensitive Areas in the HIA	35
2.10 Activi	ities/Interventions in Asunafo – Asutifi HIA	35
2.10.1	Proforest Production Landscape Programme (PLP)	35
2.10.2	Mondelez/UNDP Cocoa Life Programme (CLP)	36
2.10.3	Solidaridad Cocoa Rehabilitation and Improvement Project (CORIP)	36
2.11 Res	storation Activities	37
	mate- Smart Cocoa	
	Idlife Conservation and Protection4	
2.14 Some	key project outputs in the Asunafo-Asutifi HIA	43
3.0 Instituti	ional setup for implementing GCFRP Activities	44
3.1 Coord	dination of Interventions/Activities at the HIA Level	49
•	ration of Stakeholders in the Implementation of Interventions/Activities through the Structure	
3.3 HIA	A functional units	52
3.3.4	Hotspot Intervention Area Management Board (HMB)	53
4.0 STAKEH	OLDER ANALYSIS	55
4.1 Stake	holder Identification and Mapping	55
4.2 Public	c Consultations	56
	ITIONAL SETUP AND RESPONSIBILITY FOR ENVIRONMENTAL AND SOCIAL SAFEGUA	
	ION AND REPORTING	
	ementing Institutions	
5.2 Collal	borating Institutions	61

5	S.3 Safeguards Information System (SIS)	61
6.0	COMPLIANCE WITH ENVIRONMENTAL AND SOCIAL SAFEGUARDS IMPLEMENTATION	66
6.1	Approach to the Safeguards Monitoring	66
6.2	Safeguards compliance of legislature and policy reform	67
6.3	Tree tenure	68
6.4	Tree registration	70
6.5	REDD+ Gender mainstreaming	70
6.6	Uptake of Safeguards in REDD+ Programmes/Activities at the HIA Level	72
8.0	INSTITUTIONAL STRENGTHENING AND CAPACITY BUILDING	115
9.0	RECOMMENDATIONS AND NEXT STEPS	117
ANNE	XES	118
Anr	nex 1: Lists of stakeholders engaged	118
Т	raining on safeguards for REDD+ Regional and District Focal Persons	118
Р	Participants list for REDD+ Safeguards Training and consultation- Goaso Forest Districts	118
Anr	nex 2: Some feedback received from stakeholders (FGRM)	122
ANNE	XES Error! Bookmark not	defined.
INA	NEX 1 – Forest reserves condition scores and biodiversity assessment	123
INA	NEX 2 - Water quality Assessment	129
INA	NEX 3 - Ecologically and culturally Sensitive Areas in the HIA	130
INA	NEX 4 - Tree Species Densities in Cocoa Production Areas	133

#### **LIST OF TABLES**

Table 1: World Bank Operational Procedures triggered by the GCFRP	
Table 2: Administrative districts	
Table 3: Housing stock and Households in the Asunafo North Municipality	
Table 4: Household Data of the Asunafo South District	
Table 6: Cocoa cooperatives within the cocoa districts	
Table 7: Cocoa districts	
Table 8: Condition score for forest reserves in the Asunafo-Asutifi HIA	
Table 9: Uses of water bodies in the study area for the management and investment plan	
Table 10: Organizations/Institutions and Partner Agencies involved in the GCFRP implementation.	
Table 11: Stakeholder Matrix Model Explained with Implication on Programme Implementation	55
Table 12: Results of monitoring of activities in the HIA	
Table 13: List of some Institutional strengthening and capacity building events	
Table 14: FGRM recorded	
Table 15: Description of Forest Condition score	
Table 16: Star rating system for plant species in Ghana	
Table 17: Ten most important tree species identified in forest ecosystems	
Table 19: Red and Scarlet star rating of plant species recorded in the forests	
Table 20: Red and Scarlet star rating of plant species recorded in cocoa farms	
Table 21: Red and Scarlet star rating of plant species recorded in the cropland	
Table 22: Plant Species of Global Conservation significance recorded in the Asunafo-Asutifi HIA	
Table 23: Mammal Species of global and national conservation concern and forest reserve sites of	their
recorded presence in the HIA	
Table 24: Avifauna Species of global conservation concern recorded across some of the reserves in	
HIA	
Table 25: Reptile species of global conservation concern recorded across some of the reserves in t	
HIA Table 26: Physico-Chemical Water Quality Analysis	
Table 27: Total Coliform Analysis for Water bodies in the Study Area	
Table 28: Ecologically sensitive habitats and areas within selected forest reserves in the HIA	
Table 29: Distribution of trees on farm according LBCs	
Table 30: Desirable and Undesirable non-cocoa tree species	
Table 31: List of flora species of global conservation concern and their abundance	
LIST OF FIGURES	
Figure 1: Map of the Asunafo-Asutifi HIA	
Figure 2: land use and land cover classification output based on the combination of the supervised	
unsupervised classification methods	
Figure 3: Management (Ownership and Tenancy) of Cocoa Farmlands in the HIA	
Figure 4: Management (Ownership and Tenancy) of Farmlands by Marital Status Figure 5: Volume (in tons) of cocoa production in the landscape	
Figure 6: Trends in cocoa production in the HIA	
Figure 7: Communities within the HIA	
Figure 8: Cocoa districts in the HIA	
<del>-</del>	

### Forestry Commission

#### National REDD+ Secretariat

Figure 9: Land-use coverage in forest reserves within the HIA	31
Figure 10: Collaboration within the HIA	51
Figure 11: Governance structure within the HIA	52
Figure 12: A shrine in Ayum Forest Reserve belonging to natives of Ayomso	130
Figure 13: The Obuoho Shrine of the natives of Fawohoyeden located in the Subim Forest Reserv	ve 130
Figure 14: A swamp pool in Compartment 21 of Bia-Tano Forest Reserve	131

#### LIST OF ABBREVIATIONS

AfDB African Development Bank

CFU Colony Forming Unit

CIF Climate Investment Funds

CLP Cocoa Life Programme

COCOBOD Ghana Cocoa Board

CORIP Cocoa Rehabilitation and Improvement Project

CRI Crops Research Institute- CSIR

CREMA Community Resource Management Area

CRMC Community Resource Management Committee

CSIR Council for Scientific and Industrial Research

CSO Civil Society Organisation

DA District Assembly

EA Environmental Assessment

EMP Environmental Management Plan

EMT Executive Management Team

EPA Environmental Protection Agency

ESAP Environmental and Social Assessment Procedures

ESIA Environmental and Social Impact Assessment

ESS Environmental and Social safeguards

FC Forestry Commission

FDP Farm Development Plan

FGRM Feedback and Grievance Redress Mechanism

FIP Forest Investment Programme

FORIG Forest Research Institute of Ghana- CSIR

FP Focal Point/Focal Person

FR Forest Reserve

GoG Government of Ghana

GSWG National REDD+ Gender Sub-Working Group

HFZ High Forest Zone

HIA Hotspot Intervention Area

HMB Hotspot Intervention Area

IUCN International Union for the Conservation of Nature

#### **Forestry Commission**

JCC Joint Coordinating Committee

LBC Licensed Buying Company

LULUCF Land Use, Land Use Change and Forestry

MDAs Ministries, Departments and Agencies

MESTI Ministry of Environment, Science, Technology and Innovation

MOFA Ministry of Food and Agriculture

MMDA Metropolitan, Municipal District Assembly

MLGRD Ministry of Local Government and Rural Development

NEAP National Environmental Action Plan

NEP National Environmental Policy

NGO Non-Governmental Organisation

PCIs Principles, Criteria and Indicators

PLP Production Landscape Programme

PMU Project Management Unit

RCC Regional Coordinating Council

REDD Reducing Emissions from Deforestation and Forest Degradation

SA Social Assessment

SEA Strategic Environmental Assessment

SAP Safeguards Action Plan

SESA Strategic Environmental and Social Assessment

SHEC Sub-HIA Executive Committee

SIS Safeguards Information System

SRI Soil Research Institute- CSIR

UNDP United Nations Development Programme

UNFCCC United Nations Framework Convention on Climate Change

WB World Bank

WRC Water Resources Commission

WRI Water Research Institute- CSIR

#### 1.0 INTRODUCTION

#### 1.1 Background

The Ghana Cocoa Forest REDD+ Programme (GCFRP) is the premier emission reductions programme fully developed from a 25-year Ghana REDD+ Strategy (GRS) by the Government of Ghana through the Forestry Commission and Ghana Cocoa Board (Cocobod) with funding support from the Forest Carbon Partnership Facility (FCPF) of the World Bank. The programme seeks to significantly reduce carbon emissions resulting from cocoa expansion into forests through the promotion of appropriate climate-smart cocoa production approaches, including intensification and yield enhancement. The programme spans a mosaic landscape that produces commodities of international and national importance - cocoa, timber, palm oil, and food crops. However, the dominant crop in the landscape and also of national importance is the cocoa from which the programme derives the name "Ghana Cocoa Forest REDD+ Programme".

Cocoa is Ghana's most important agricultural commodity, accounting for roughly 57 per cent of all agricultural exports and supporting the livelihoods of about 2.5 million rural farmers and their dependents. Cocoa production is predominant in the High Forest Zone (HFZ) of Ghana. The Western Region holds the largest area of remaining primary forest in Ghana and produces over 50per cent of the country's cocoa beans. However, Ghana's forests have come under severe threat from agricultural expansion, which is the major cause of forest loss, mainly driven by cocoa production. This makes cocoa production the single biggest driver of deforestation in the landscape<sup>1</sup>. Underlying causes for this include limited financial and technical support for sustainable cocoa production leading to expansion into forest areas; legal disincentives to maintaining trees on farms; a lack of land use planning and landscape management; and a lack of collaboration amongst cocoa stakeholders.

In line with the goal of GCFRP, on-the-ground implementation of GCFRP is routed through Hotspot Intervention Areas situated within the GCFRP operational area. The Asunafo – Asutifi HIA is one of the designated landscapes where GCFRP implementation is underway with the support of a consortium made up of Forestry Commission, COCOBOD, World Cocoa Foundation (WCF), Mondelez, United Nations Development Programme, Proforest, Tropenbos Ghana and Touton. The partnership adopts a jurisdictional approach which ensures that all stakeholders

8 | Page

 $<sup>^1</sup>$  Partnership for Productivity Protection and Resilience in Cocoa Landscapes (3PRCL) – Touton https://3prcocoalandscapes.com/about/intro-background

across the cocoa sector commit to and collaborate on achieving Climate Smart Cocoa which is tied to Ghana's Emission Reduction Programme. Key activities implemented in the HIA include Enrichment Planting, Modified Taungya System, Trees-On-Farm, Climate Smart Cocoa, Mondelez-UNDP International Cocoa Life Programme, Solidaridad Cocoa Rehabilitation and Improvement Project (CORIP), Proforest Production Landscape Programme and the COCOBOD Cocoa Artificial Hand Pollination. All these interventions are primarily aimed at helping farmers with the necessary ecological and economic investments to ensure sustainable optimum cocoa production.

The United Nations Framework Convention on Climate Change (UNFCCC) requirements as stipulated in the Warsaw Framework for REDD+ recognizes that safeguards are a key part of REDD+ implementation and link the Cancun safeguards to results-based payment. This requires that countries implementing REDD+ should demonstrate how they have addressed and respected safeguards through the implementation of their REDD+ interventions. One of UNFCCC's key priorities is ensuring that social and environmental safeguards are adhered to, throughout the REDD+ process. In addition, since the Carbon Fund via the World Bank will be purchasing the ERs generated from the GCRFP, environmental and social risks associated with the GCRFP activities would be mitigated and addressed using the World Bank safeguards policies and procedures. To comply with the World Bank's safeguards requirements, Ghana has carried out a Strategic Environmental and Social Assessment (SESA) to better understand the environmental and social concerns of the programme, and to better define the necessary mitigation mechanisms and safeguards compliance issues associated with activities to be implemented in the GCFRP. Specifically, it details the risks and opportunities, and identifies the World Bank Safeguards policies triggered. The SESA report resulted in an Environmental and Social Management Framework (ESMF) to guide the implementation of the proposed ER programme. The National REDD+ Secretariat (NRS) of the Forestry Commission (FC) ensures that mitigation measures and recommendations in the ESMF applicable to the ER Programme area are implemented.

Table 1: World Bank Operational Procedures triggered by the GCFRP

World Bank	Potential to be Triggered under REDD+ in Ghana
Safeguard	
Policy	

OP 4.01:	GCFRP will engage in activities such as tree planting and animal rearing, that use
Environmental	forest resources in the HIAs and potentially impact other environmental areas.
Assessment	These activities may have environmental impacts on a limited scale, but an ESMF
	has been prepared to guide in addressing or mitigating potential impacts.
OP 4.04:	Some of the HIAs contain critical ecosystems (flora and fauna within and around
Natural	the forest reserves). GCFRP will enhance the quality of the management of these
Habitats	critical ecosystems and reduce risks associated with cocoa and other agroforestry
	practices. The ESMF guides avoiding or mitigating impacts on natural habitats.
OP 4.36:	Forest policy and management are the primary focus of this project, in addition to
Forests	trees in the agroforestry landscape. The ESMF includes guidance on managing
	forest ecosystems and their associated resources.
OP 4.09:	The project will not directly finance the use of pesticides but will promote
Pest	integrated pest management (IPM) and climate-smart practices and resilient
Management	'shade' cocoa. The project-specific Pest Management Plan has been prepared. The
	ESMF provides identification of IPM activities linked to cocoa enhancement
	activities. In addition, key environmental and social issues and risks associated
	with chemical applications in cocoa have been analyzed in the ESMF.
OP 4.11:	The ESMF and Process Framework incorporate screening to ensure that the
Physical	project would not have any negative impact on sacred sites. Screening of sites for
Cultural	pilot activities will include specific screening under the ESMF.
Resources	
OP 4.12:	No involuntary resettlement is expected. However, as part of plans for ensuring
Involuntary	that forests are protected and well managed, there will be efforts to reduce
Resettlement	encroachment due to the expansion of cultivated areas. These restrictions of
	access will be negotiated with farmers. Inputs and incentives will be offered to
	increase agricultural productivity within the historical boundaries of admitted
	farms. Process Framework will be used to guide and ensure participatory
	processes during implementation.

This Safeguards Implementation and Monitoring Report has been developed to demonstrate how environmental and social safeguards requirements of the World Bank, as well as the

relevant national laws and regulations, policies and institutional requirements, are being adhered to throughout the implementation of activities/interventions in the Asunafo-Asutifi HIA.

#### 2.0 GENERAL DESCRIPTION OF ASUNAFO - ASUTIFI HIA

#### 2.1 Basic Administration

Located in the Ahafo Region of Ghana, the Asunafo-Asutifi HIA landscape encompasses four administrative districts namely: Asunafo North, Asunafo South, Asutifi North and Asutifi South (Figure 1). Asunafo North Municipality was formerly part of the then-larger Asunafo District from 1988 until the southern part of the district was split off by a presidential decree on 12 November, 2003 (effectively 17 February, 2004) to become Asunafo South District. The remaining northern part was renamed Asunafo North District which was later elevated to municipal status on 29 February 2008. The municipality is located in the western part of Ahafo Region and has Goaso as its capital town. With about 251 communities, the municipality shares boundaries with Asutifi South and Asutifi North in the East, Asunafo South in the Southeast and Asutifi North in the Northeast. The office of the Municipal Chief Executive is at the apex of the municipal administration, followed by the Executive Committee, which serves the executive, as well as the coordinating offices of the assembly.

Asunafo South District was carved out from the then Asunafo District. The Asunafo South District was established by Legislative Instrument L.I. 1773 in 2012. The district shares common boundaries with Asunafo North Municipal in the North, Atwima Mponua District of the Ashanti Region in the east and Juaboso District of the Western North Region in the southwest. The Asutifi South District Assembly is made up of Twenty-Three (23) Elected Members and Eleven (11) Government Appointees; One (1) Member of Parliament and a District Chief Executive. The district has Four (4) Area Councils, namely; Acherensua, Hwidiem, Nkaseim and Dadiesoaba. The district has a total of Twenty-Three (23) Unit Committees.

The Asutifi North District was formerly part of the then-larger Asutifi District since 1988 until the southern part of the district was split off to create Asutifi South District on 28 June, 2012. The remaining northern part is Asutifi North District. The district assembly is located in the eastern part of Ahafo Region and has Kenyasi as its capital town. It shares boundaries with Sunyani Municipality, Tano South Municipality, Dormaa Central Municipality, Asunafo North Municipality and Asunafo South, Ahafo Ano South West and Ahafo Ano North Districts. The district has one constituency and 36 Electoral areas. There are 36 Assembly Members who are elected by universal adult suffrage to represent the various Electoral Areas in the District. In addition, there

are 11 Assembly Members appointed by the government bringing the total number of Assembly Members to 25.

The Asutifi South District has Hwidiem as the capital and it is about 3.2 km<sup>2</sup> away from the mother District Capital, Kenyasi. The district was created when the Asutifi District Assembly was divided into 2 in 2012. The Legislative Instrument that established the District Assembly is L.I. 2054 of 2012. The district has one constituency with 27 electoral areas and 36 Assembly members. The assembly members comprise of the elected members, one from each of the 27 electoral areas as well as the nine government appointees and are headed by the Presiding Member. There are four area councils namely Hwidiem, Dadiesoaba, Acherensua and Nkaseim.

Table 2: Administrative districts

Region	District	District Capital
Ahafo Asunafo North Municipal		Goaso
	Asunafo South	Kukuom
	Asutifi North	Kenyasi
	Asutifi South	Hwidiem

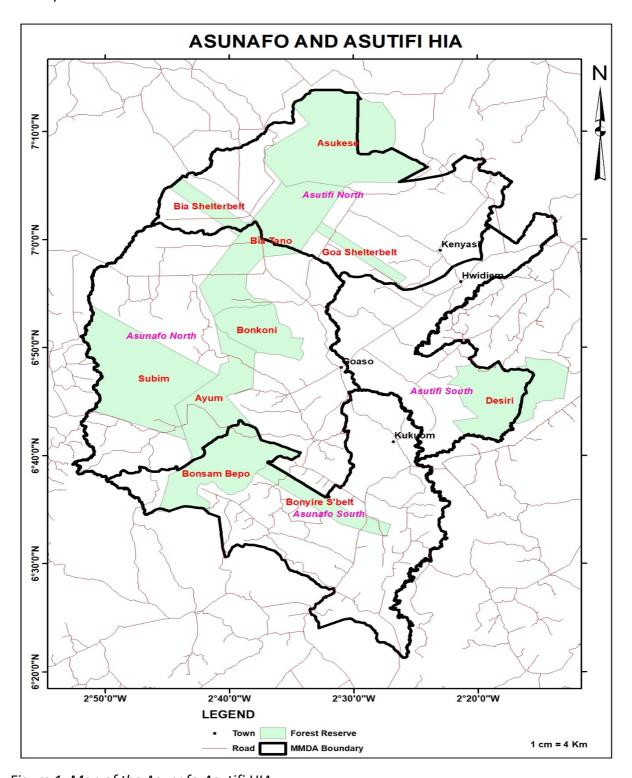


Figure 1: Map of the Asunafo-Asutifi HIA

#### 2.2 Socio-economic, geographic and environmental profile

#### 2.2.1 Asunafo North Municipality

The Asunafo North municipality has a total land size of 1093.7 km² with about 389.7 km² covered by forest reserves (which equates to / represents about 40.93% of the total land area) and makes up about 3.5% of the total land area of Ahafo Region. Agricultural activities, mainly crop Safeguards implementation & monitoring report

14 | Page

production comes next consuming about 34.06% of the land area; habited area constitutes about 13.16% of the total land area whilst other unspecified uses make up 9.16%. With four (4) urban settlements and two hundred and seventy-one (271) rural settlements, the municipality is predominantly rural. According to the 2010 Population and Housing Census of Ghana (2010 PHC), the urban settlements are Akrodie, Fawohoyeden, Goaso and Mim with a combined population of 60,026 people, which is 44.8% of the population of the Municipality. The densely populated areas in the Municipality are Goaso, Mim, Fawohoyeden, Akrodie, Kasapin and Ayomso. The Municipality has three Traditional Areas: Goaso, Mim and Akrodie.

The municipality has a gently rolling landscape with the topography more rugged towards the north-eastern (Mim Area) and south-western (Abuom Area). The soil type in the municipality is mostly forest ochrosols which supports crops like plantain, cocoyam, cocoa, oil palm, cassava, maize, etc. The municipality is drained by 2 rivers, namely the Goa and the Ayum. The vegetation is mainly characterized by tall trees with evergreen undergrowth and has an abundance of economic trees. Scattered patches of secondary or broken forests are the characteristics of the vegetation. This has been as a result of farming, lumbering and building activities. In the Municipality, the prevalent farming practice is the slash and burn method of land clearing. According to the Asunafo North Municipal Assembly, from the field information gathered from the surveys carried out in the municipality, there is an indication that poultry, cattle, sheep, goats, turkeys, ducks and guinea fowls are the domestic animals reared in the municipality. The population of the municipality according to the 2010 Population and Housing Census (PHC) stood at 124,685 with 62,854 males and 61,831 females; while the Municipal Assembly estimated a figure of 147,290 in 2017, with females and males constituting 50.88% (74,948) and 49.12% (72,342) respectively. The urban areas take up 44.8% whilst rural areas take 55.2% of the population with migrants constituting 39.4% in the municipality. Of the employed population, 60.3 percent are engaged as skilled agricultural, forestry and fishery workers, 13.4 percent in service and sales and 1.7 percent are engaged as managers, professionals, and technicians.

Table 3: Housing stock and Households in the Asunafo North Municipality

Categories	Asunafo	Urban	%	Rural	%
	North				
Total Population	147,290	66,026	44.8	81,264	55.2

Number of Houses	18,704	5,708	30.5	12,996	69.5
Number of households	27,232	11,041	40.5	16,191	59.5
Average Household size	4.5	4.2	-	4.7	-
Average households per	1.5		-	-	
house					

(Source: Municipal MTDP (2018 – 2021))

#### 2.2.2 Asunafo South District

Asunafo South District has an estimated land size of about 3,737 km<sup>2</sup>. The district is located at the southern part of the Ahafo Region with its capital as Kukuom. The district shares borders with the Asunafo North Municipal to the north and the Juaboso District to the south-west. The district lies within the moist semi-deciduous forest region of Ghana where different tree species of economic value such as Onyina/Ceiba, Dahoma, Sapele are found. The district has two main rivers namely: River Tano and River Sui.

The population of the district according to the 2010 PHC stood at 95,580 with 48,836 males and 46,744 females. With an annual growth rate of 2.6%, the population was estimated at 102,328 as at 2017 with females and males constituting 50.2% and 49.8% respectively. Majority of the population are migrants from other parts of the country who engage in share cropping of cocoa. The population is generally youthful with a potential labour force of about 52.4%. The population density is 87 persons/km<sup>2</sup> compared to regional estimate of 68 persons/km<sup>2</sup> as of 2017. Of the employed population, about 74.2 percent are engaged as skilled agricultural, forestry and fishery workers, 9.1 percent in service and sales, 6.6 percent in craft and related trade, and 5.1 percent are engaged as managers, professionals, and technicians. 85 percent of households in the district are engaged in agriculture but is done largely at the subsistence level except cocoa, which is mainly for export. Most households in the district (98.7%) are involved in crop farming, with poultry being the dominant animal reared there. The industrial sector is made up of few agroprocessing facilities such as gari processing, cassava, and oil palm processing. The commercial sector deals in trading of manufactured goods like detergents, cutlasses, agro chemicals and cosmetics and foodstuffs such as plantain, cassava, cocoyam, and palm oil. Majority of the people in the district largely depend on the forest resources for their livelihood by engaging in farming, lumbering, hunting, Bee keeping and snail rearing. Among these are timber and other

Non-Timber Forest Products like fruits, mushrooms, herbs and snails. The district has two forest reserves: Bonsam Bepo and Abonyere.

The relatively high population density implies high pressure on land for agro-commodity production since agriculture is the main socio-economic activity of the inhabitants. In terms of the spatial organizations, the human settlements of the district are predominantly rural with 83% of the population being in rural settlements (Table 4). The urban settlements are Kukuom and Sankore which are also the seat of the two traditional councils in the district and which together make up 17% of the population.

Table 4: Household Data of the Asunafo South District

Categories	Asunafo South	Urban	Rural
Total Population	102,328	17,396	84,932
Number of households*	15,220*	3,404	11,816
Number of households*	20,241*	5,764	14,477
Average Household size*	4.7	4.2	4.9
Population per house*	6.2	7.1	6

(Source: Adapted from District MTDP (2018 – 2021) and the 2010 Population and Housing Census\*)

#### 2.2.3 Asutifi North District

With a total land surface area of 936km², the Asutifi North District is one of the smallest in the Brong Ahafo Region (2% of the total land area) but the larger of the two Asutifi districts (Asutifi North and South). The population of the district according to the 2010 PHC stood at 52,259 with 26,761 males 25,498 females and an estimated population of 62,817 as of 2017. The district has a population density of 73 persons/km² which is far above the regional density of 68 person/km². Forest reserves which constitute about 31% of the land area and mining concessions have taken up a significant portion of arable land of the district. Apart from Kenyasi #1, Kenyasi #2 and Ntotroso which are urban settlements, the other communities are predominantly rural. There are three Traditional Councils within the district at Kenyasi #1, Kenyasi #2 and Ntotroso.

The district is endowed with good deeply weathered soil and favourable climate and can boast of a wide variety of forest trees such as Wawa, Esa, Kyenkyen, Odum, Ofram and Fununtum. Aside the forest which also provides timber as a source of revenue and foreign exchange, there are farm crops such as cassava, cocoyam, plantain, yams and other cash crops like cashew, oil palm and cocoa made available in the district that are of a high economic value. The economy is mostly agrarian with most of them being peasant farmers who largely depend on rudimentary methods of farming. Nearly three out of every five persons (58.0%) employed in the district are in skilled agriculture, forestry or fishery while a little over one out of every five (11.2%) persons in the employed population is service or sales workers. Craft and related trade workers form 10.4 percent of the employed population. Since it began in 2004/2005, gold mining has had a significant impact on socio-economic development as jobs have been created, revenue generated, and social responsibility interventions/activities undertaken to complement the effort local government administration. A lot of the local population are also engaged in the service sector in the district. As at March 2017, a total of 1210 (34.8%) out of 3,473 formal sector workers in the district were engaged by Newmont Gold Ghana Limited (NGGL) directly and indirectly.

#### 2.2.4 Asutifi South District

In terms of land area, the Asutifi South District covers about 597.2440 km². It was created from the then Asutifi District in 2012 and shares boundaries with Asutifi North District to the north, Ahafo Ano North Municipal to the east, Asunafo North Municipal to the west, Atwima Mponua District to the south-east, and Asunafo South District to the south-west. The district lies within the forest plateau and has a vegetation type dominated by semi-deciduous forest. Man's activities notably farming, lumbering and occasional bush fires have however disturbed this vegetation. This has transformed some areas into a deprived wood savannah. Such transitional zones could be observed around Kensere and Dadiesoaba. There are however, large areas of forest reserves in the district which include Asukese Forest Reserve, Bia Tam Forest Reserve and Desiri Forest Reserve.

Asutifi South District has a projected population size of about 67,196 as at 2020 with a growth rate of about 2.3 percent. The males in the district constitute 34,942 (52%) while females are 32,254 (48%). The economy of the district is driven by service and administration with pockets

of industrial activities. Agricultural activities in the district are centred mainly on crop production. Agriculture employs about 64% of the potential labour force. 52% of these are males and 48% are females. There are no large-scale farming activities in the district, implying that agriculture is basically subsistence. The major food crops grown are maize, cassava, plantain, and cocoyam. Major vegetables grown are tomatoes, garden egg, okro, and pepper. Cash crops grown include cocoa, oil palm, coffee and cashew.

#### 2.3 Land cover Dynamics of the Asunafo-Asutifi HIA

Understanding the ecological components and characteristics of any landscape is important for developing interventions for the landscape. This is because ecosystems such as forests, wetlands and water bodies perform critical roles that are vital to the well-being of communities, sustainability of agriculture and the sustainability of the environment. The Asunafo-Asutifi HIA, with a total area of 326,811ha has significant socio-economic, ecological, and cultural values. Major land cover types identified include closed forest and open forest, agricultural land, waterbodies and human settlements with forests and cocoa farms being the major land use types in the HIA. Table 5 presents the relative proportions of the land use and land cover types in the landscape.

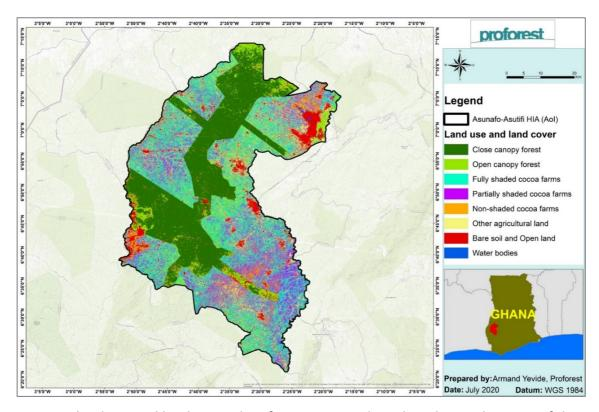


Figure 2: land use and land cover classification output based on the combination of the supervised and unsupervised classification methods

Table 5: Estimated size of the final land use and landcover classes in the Asunafo-Asutifi HIA

Land use and land cover classes	Area in hectare	Percentage (%)
Bare soil and Open land	22,414.84	6.9
Close canopy forest	85,866.99	26.3
Open canopy forest	33,856.03	10.3
Fully shaded cocoa farms	82,948.20	25.4
Non-shaded cocoa farms	14,250.29	4.4
Partially shaded cocoa farms	45,413.79	13.9
Other agricultural land	41,831.76	12.8
Water bodies	229.58	0.1
Total	326,811.49	100.0

#### 2.4 Traditional structures

There exists a dynamic traditional authority structure in the HIA. The Akan traditional governance system which is based on kinship and organized in a hierarchy of chieftaincy institution pertains in the HIA. Within the Asunafo-Asutifi HIA, the Traditional Council headed by the Paramount Chief (Omanhene) is the highest traditional authority and accounts directly to the Asantehene. Paramount Chiefs are custodians of the land and natural resources, hence are recipients of royalties from timber and mineral exploration and have statutory and customary ownership rights to land and natural resources within their traditional areas. Traditionally, the HIA is composed of ten (10) traditional councils namely: Akrodie; Goaso; Hwidiem; Kukuom; Mim; Kenyasi #1; Kenyasi #2; Ntotoroso; Acherensua and Sankore and one divisional council i.e., Ahafo-South Division. Additionally, a fraction of the HIA intrusively falls under the Nkawie Paramountcy in the Ashanti region. Each of the Traditional Council is represented at each of the District Spatial Planning Committee in the HIA. The Stool Lands in the HIA are endowed with timber and mineral resources from which the Traditional Councils receive royalties in accordance with Article 257(6) and Article 267 (6) of the 1992 Constitution

#### 2.5 Settlement pattern, livelihoods and markets

According to a case study on Asunafo-Asutifi HIA by Proforest, the HIA as a whole has an estimated population of 312,435 inhabitants living in clustered settlements (Figure 7 shows the communities within the HIA). The settlement pattern is nucleated with the majority of the population residing in rural areas. Inhabitants of the landscape are mainly indigenes with a considerable migrant population due to rich natural capital endowments, ranging from minerals to timber and arable lands for farming. Land ownership and access rights are governed by traditional systems, with about 80% of the lands owned by Stools. Access to land for farming in the landscape is mainly through family inheritance. Assessment done for the draft management and investment plan for the Asunafo – Asutifi HIA shows the most common type of ownership of farmlands among cocoa farmers sampled was self-ownership (88.01%) for both males and females followed by caretakers (11.0%). About 11% of farms analysed were managed by caretakers and sharecroppers whiles 88.01% were managed by farm owners who are by extension, responsible for the management of their cocoa farms. A rather small number of the farms (0.99%) are managed by the farm owner with the assistance of a permanent or seasonal hired labourer/worker. The active involvement of farmland owners in management of their respective cocoa farms has promoted cocoa cultivation in the landscape evidenced by the recognition of the farmer union in the HIA as part of the seven cocoa cooperative unions established in Ghana. Sharecropping was the main means of access to land for mainly nonnatives for farming in the landscape. *Abunu* and *Abusa* are the main sharecropping arrangements within the landscape with *Abunu* being the dominant type.

Under the Abunu tenancy, the proceeds from the harvest or the farm may be divided equally between the tenant and the landowner. Before this division, the harvest from cover crops such as plantain and cocoyam are shared equally, usually after sales, between the landowner and the farmer. During the division of the proceeds, the landowner has the first choice of the products as divided. This old practice that goes back to the pre-independence era, places an initial economic burden on the *Abunu* farmer as he/she is solely responsible for all the labour and cost associated with land preparation and cultivation. The continuous improvement in the producer price of cocoa from the early 1990s incentivised cocoa production and this saw a rapid expansion of the Abunu system (Hill, 1963, Ruf, 2011) with natives and non-native farmers practicing it.

In the case of the Abusa, the ratio of the tenant farmer's acreage to that of the landowner is two to one. Again, it is the landowner who has first choice, and in a large number of cases he takes care of the farm and harvests the crops himself. In some cases, however, the tenant farmer is employed to harvest the crop and take care of the farm for one-third of the harvest. In other cases, an entirely new person may be hired to take care of the farm under similar terms. While this arrangement allows those with fewer resources or social networks to move into cocoa production, it does make sharecroppers vulnerable to the whims of their landlords.

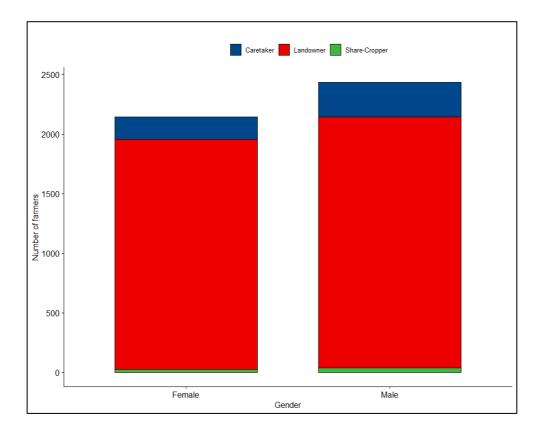


Figure 3: Management (Ownership and Tenancy) of Cocoa Farmlands in the HIA

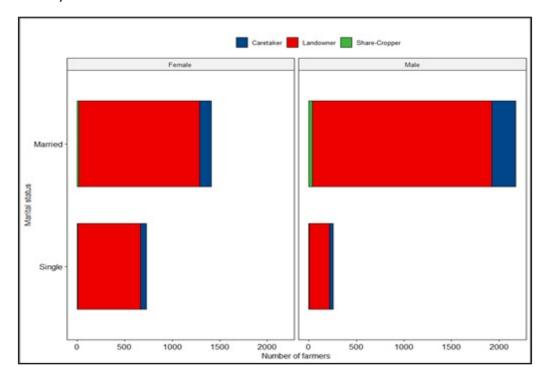


Figure 4: Management (Ownership and Tenancy) of Farmlands by Marital Status

The landscape is one of the major agro-commodity production landscapes in Ghana that is noted for cocoa production and accounts for about 10% of the national cocoa output. Of the total landscape area of 328,512ha, 62% is under agricultural production of which cocoa is a major component. Forest is a significant feature in the landscape, accounting for 32% of the land area. As with most agro-commodity production landscapes, deforestation caused by agricultural expansion into forests, and logging (both legal and illegal), is high in the Asunafo-Asutifi landscape.

Cocoa cultivation is the main socio-economic activity accounting for about 70-80% of the land-use under agriculture. According to the draft management and investment plan for Asunafo-Asutifi HIA, the volume of cocoa production in the landscape from the 2014/2015 – 2018/2019 cocoa seasons was 343,553 metric tons, with Asunafo North accounting for 61% of the total cocoa production in the landscape. Consistent with the general trend in Ghana; cocoa cultivation in the landscape is mainly by smallholder, low-income, aging farmers who cultivate on a rather small-scale with farm sizes ranging from less than a hectare to about ten hectares. Cocoa productivity is generally low with majority of the farmers (>72%) within the low to medium production level (400 – 700kg/ha); a situation that is occasioned by low scale of production,

inadequate investment of inputs, inadequate adherence to good agricultural and environmental practices and the prevalence of low-yielding, old and moribund cocoa farms.

As indicated in the draft management and investment plan for the HIA, the relatively high volume of cocoa production in Asunafo North and Asunafo South is evident with the presence of two vibrant farmer unions, the Asunafo North Municipal Cooperative Cocoa Farmers and Marketing Union and Kukuom (AGL) Cooperative Cocoa Farmer and Marketing Union Ltd with a combined membership of about 10,000 farmers. A relatively much smaller farmer associations: the Biakoye Farmers Association and Ntotroso Cocoa Farmers Association with a combined membership of about 145 farmers exists in the Asutifi North District. Each of the farmer unions in Asunafo North and Asunafo South are made up of cooperative societies at the farming community level. It should however be noted that at the community level not every farmer is a member of the cooperative society. Despite the potential logistical and technical benefits that farmers derive from joining a cooperative society, membership is voluntary and there are always those farmers who choose to be independent and would rather not join. This situation always presents the difficulty of disseminating extension education and support as well as getting reliable data of cocoa productivity and other relevant parameters at the community level.

Information accessed from the Cocoa Health and Extension Division (CHED) at Goaso indicates the presence of 195 Cooperative Societies with membership of 45,598 farmers. The volume (in tons) of cocoa production recorded in the Asunafo-Asutifi HIA in the last five years (cocoa crop seasons) is presented in Figure 5.

Table 6: Cocoa cooperatives within the cocoa districts

Cocoa district	Cooperatives	Mother Coop
Sankore	167	1
Goaso	-	1
Dadiesoaba	189	1

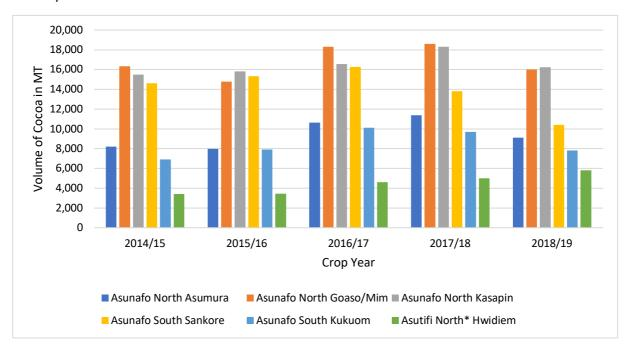


Figure 5: Volume (in tons) of cocoa production in the landscape<sup>2</sup>

A trend analysis of cocoa production statistics over the past five years (crop season) showed that Asunafo North accounted for about 60% of cocoa production in the HIA, whilst the Asunafo South and Asutifi North together produced about 40% of the total output from the Asunafo-Asutifi HIA.

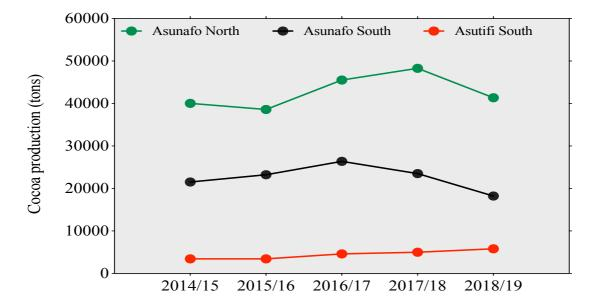


Figure 6: Trends in cocoa production in the HIA

<sup>&</sup>lt;sup>2</sup> Asutifi North cocoa is graded and sealed by Quality Control Company in either Goaso or Hwidiem depending on the location of the society or LBCs operations. Data Source: Research, Monitoring and Evaluation Department of COCOBOD, 2020

Results of the farmer database analysis done for the management and investment plan for the HIA showed that cocoa production is generally small-scale with farm size ranging from < 1 ha – > 10 ha across the 41 Societies and this appeared to be a good reflection of the situation in the entire landscape. These results compare well with COCOBOD's data that puts cocoa farm sizes to be ranging from 0.4 to 4.0 ha with an estimated total cultivation area of about 1.45 million hectares (COCOBOD cited in Anim Kwapong and Frimpong, 2005).

Typical of Ghanaian farming communities, family labour is the most dominant type of labour accounting for about 54% of all types of labour used for farming in the landscape. About 24% of farmer's use hired labour popularly known as "by day". The "Nnoboa" or co-operative system accounts for 12%, whilst the sole farmer labour is 10%. In most instances, farmers make use of more than one type of labour mostly depending on the farm size, the particular farming activity being undertaken and the financial position of the farmer to hire labour. This situation has been occasioned by low-scale of production, inadequate investment of inputs, inadequate adherence to good agricultural and environmental practices and the prevalence of low-yielding, old and moribund cocoa farms. There are several initiatives with focus on enhancing cocoa productivity and environmental sustainability in the landscape and these appear to have achieved significant improvement in cocoa productivity and livelihood of farmers. However, these initiatives and interventions are limited in their scope, scale, and time, resulting in uneven impacts across communities within the landscape. Cooperation among the different interventions in the cocoa sector in the landscape appear non-existent, resulting in inconsistent productivity and conflicting sustainability extension messages and practices across the landscape.

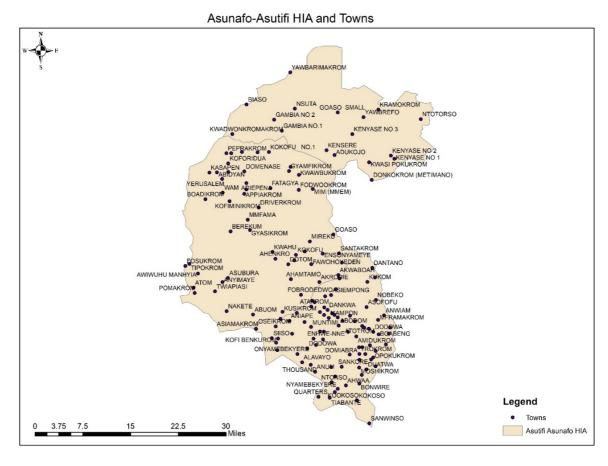


Figure 7: Communities within the HIA

#### 2.6 Cocoa Districts and Cocoa Health and Extension Division Programs

Ghana Cocoa Board (COCOBOD) operates in the seven (7) Cocoa Regions of Ghana namely; Eastern, Ashanti, Central, Ahafo, Western North, Western South and Volta Regions. The seven Cocoa Regions are further divided into 41 Districts, with three of them within the Asunafo-Asutifi HIA (Table 7 & Figure 8).

Table 7: Cocoa districts

Cocoa District	Office Location	Administrative District	Region
Sankore Cocoa District	Sankore	Asunafo-South	Ahafo
Goaso Cocoa District	Goaso	Asunafo-North	Ahafo
Asutifi South Cocoa District	Dadiesoaba	Asutifi-North	Ahafo

The Cocoa Health and Extension Division (CHED) is the unit within Ghana Cocoa Board responsible for the control of cocoa swollen shoot virus disease, rehabilitation of old and

unproductive cocoa farms; extension services within COCOBOD and leads the Cocoa Management System by measuring cocoa farm sizes and rehabilitation of cocoa farms. CHED collaborates with Seed Production and Quality Control Units of the COCOBOD. These units support CHED in raising economic trees and support community sensitization under the Environmental and Social Sustainable Project (ESSP) which has being ongoing since 2019. The Ghana Education Service, and Department of Social Welfare and Community Development also support CHED with awareness creation on gender and child labour issues in cocoa communities. CHED is currently training farmers on Climate Smart Agriculture; and distributing economic shade trees to farmers to be planted in cocoa farms.

The seven Cocoa Regions are further divided into 41 Districts, with three of them within the Asunafo-Asutifi HIA.

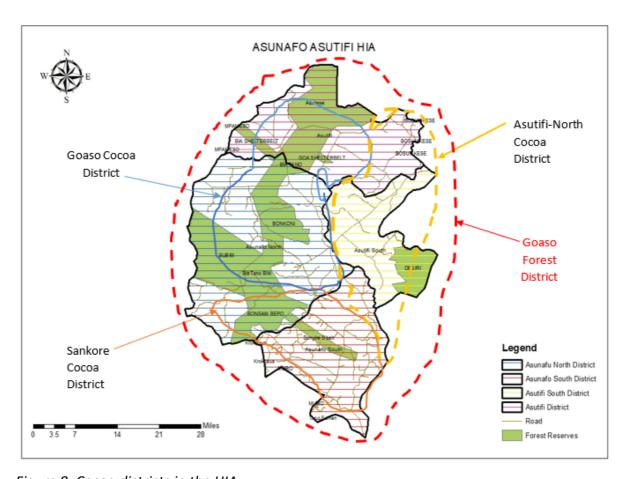


Figure 8: Cocoa districts in the HIA

#### 2.7 Forests, biodiversity, & threats

#### 2.7.1 Conditions of Forest Reserves

Forest condition score assessment<sup>3</sup>, as presented in the draft management and investment plan of the HIA, showed that all the nine forest reserves in the HIA have experienced various degrees of degradation from human-induced disturbances including logging (legal and illegal), wildfire, encroachment of food crop farms and illegal expansion of admitted farms. The assessment of the forest condition showed that all the nine forest reserves have condition score above 2, which indicate high levels of disturbances.

Table 8: Condition score for forest reserves in the Asunafo-Asutifi HIA

Forest Reserve	Present	Reference Condition
	Condition Score	Score (RMSC, 2015)
Abonyere Shelterbelt	6	N/A
Asukese Forest Reserve	4	3
Ayum Forest Reserve	4	N/A
Bia Shelterbelt	4	N/A
Bia Tano Forest Reserve	4	N/A
Bonsambepo Forest Reserve	4	4
Bonkoni Forest Reserve	3	N/A
Goa Shelterbelt	4	5
Subim Forest Reserve	3	N/A

Source: RMSC, 2015

Among the nine forest reserves, Abonyere Shelterbelt Forest Reserve was found to be the most degraded from logging and farm encroachments and currently dominated by food crop farms, and farm bushes with hardly any significant cover of closed forest. Subim Forest Reserve and Bonkoni Forest Reserve scored the highest condition score of 3. However, Subim Forest Reserve continues to be degraded through illegal logging, extension of cocoa farms within the admitted farm areas and proliferation of illegal food crop farms. The reserve is estimated to have lost

<sup>&</sup>lt;sup>3</sup> The forest condition score system is based on the degree of degradation in the forest at any given time by which a forest could be judged healthy or otherwise. The condition score runs from 1 to 6, with condition 1 being a forest with minimal or no signs of physical disturbance while a condition 5 is a grossly degraded forest reserve, with few upper canopy trees. A condition 6 forest reserve has no significant forest cover at all. Scores 1-3 are low to moderate disturbance, deemed ecologically tolerable, with healthy regeneration of timber trees and other forest plants usually abundant (Hawthorne and Abu-Juam, 1995).

about 52ha of forests every year between 2017 and 2019 (Lossou *et al.,* 2019). Bonkoni FR does not have any existing farmlands but there are high levels of illegal logging activities within the reserve.

Ayum, Asukese, Bonsambepo, Bia-Tano, and Bia Shelterbelt Forest Reserves all scored 4. This implies that these forests have been previously impacted by unsustainable and unregulated logging activities (Hawthorne and Abu-Juam, 1995). Asukese FR was more degraded compared to the reference condition score of 3 (RMSC, 2015). This is partly attributed to the expansion of existing farms beyond their boundaries and the establishment of new farms in the reserve. In addition, there are illegal logging activities that continue to remove trees and destroy the residual forests. Lossou *et al.* (2019) estimated an annual forest loss of 0.65 km², 0.3 km², and 0.09 km² of closed forests for Bonsambepo FR, Bia Shelterbelt FR and Bonkoni FR, respectively. About 11.91 km² of area in Bonsambepo FR has been classified as farmlands.

Abonyere Shelterbelt FR presents a unique situation with a score of 6. The Shelterbelt FR has been grossly degraded to the extent that the existing habitat is almost a savanna. Large portions of the shelterbelt have been taken over by illegal farm, grasses, and the invasive alien, *Broussonetia papyrifera* and *Chromolaena odorata*. Various food crops including rice, maize, cocoyam, yam, and plantain are grown by farmers who have illegally taken over the forest reserve. Few patches of relict forest remained scattered over the landscape. Estimates have shown that the closed forests in the reserve reduced from 36.77 km² in 1990 to 0.39 km² in 2017. On the other hand, the areas occupied by open forests increased from 14.01 km² to 45.23 km² within the same period (Lossou *et al.*, 2019). Goa Shelterbelt with a condition score of 4 appeared to have benefitted from the implementation of enrichment planting and improvement in the monitoring of illegal activities initiated by the Forestry Commission.

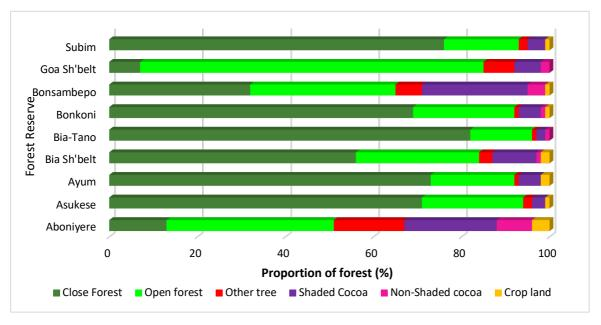


Figure 9: Land-use coverage in forest reserves within the HIA

#### 2.7.2 Overview of Biodiversity of the HIA

With nine forest reserves that together account for about 37% of the land area, the landscape is endowed with rich flora diversity<sup>4</sup>. Flora assessment of the landscape using a stratified random sampling recorded a total of 189 vascular plant species with diameter at breast height of 10 cm and above. The flora community included one Endangered, eighteen (18) Vulnerable and five (5) Near Threatened species. *Tieghemella heckelii*, the only endangered plant species recorded in the study, is one of the important timber species in the timber trade. The species has important ethnobotanical values in the treatment of infections and snake bites (Kipri *et al.*, 2017). The species has been heavily exploited in Ghana leading to declining stock levels in the high forest zone (Oteng-Amoako, 2006). The flora community of the landscape included many Red and Scarlet Star species in both on and off-reserve farmland areas, particularly in the cocoa farms.

Although results of biodiversity assessment<sup>5</sup> conducted for the management and investment plan indicated that keystone megafauna such as elephant are no longer present in the Asunafo-Asutifi forest enclave, the landscape, was found to be endowed with high diversity of fauna and flora species as well as ecosystems of high conservation significance. Biodiversity assessment of the landscape identified a large fauna and flora community with significant presence of species

<sup>&</sup>lt;sup>4</sup> Refer to annex

<sup>&</sup>lt;sup>5</sup> Refer to annex

of global conservation concern. These comprised 22 medium to large mammal species of which eleven (11) are of global conservation concern and listed on the IUCN Red List of Threatened species. These include two Critically Endangered (chimpanzee and white-thighed colobus), one Endangered (white-bellied pangolin), three Vulnerable (Olive Colobus, Lowe's monkey and long-tailed pangolin) and five Near Threatened (Forest Buffalo, Bongo, Yellow-backed duiker, Bay Duiker and Slender-tailed squirrel) species.

Out of the over 250 bird species recorded in the landscape, five are of global conservation concern and listed on the IUCN Red List of Threatened Species<sup>6</sup>. These include the hooded vulture, which is listed as Critically Endangered, the grey parrot, which is listed as Endangered, White-necked Picathartes which is listed as Vulnerable and three other species (green-tailed bristlebill, copper-tailed glossy starling and rufous-winged illadopsis) all of which are listed as Near-Threatened on the IUCN Red List of Threatened Species. Other fauna species of global conservation concern with known occurrence in the landscape include the Endangered Home's Hinged Tortoise and the Serrated Hinged Tortoise and West African Dwarf Crocodile both of which are listed as Vulnerable on the IUCN Red List.

According to the people living in the communities, all the waterbodies assessed in the Asunafo-Asutifi landscape were endowed with high diversity of aquatic life. There were two (2) main fish species available in the waterbodies and these are the catfish and tilapia. The African Snakehead, (*Parachanna obscura*), was among the fish species mentioned by respondents in the Goa watershed as being present. The snakeheads are known to thrive in the major watersheds in Ashanti, Brong and Ahafo, Eastern and Western Regions. Snakeheads are likely to be encountered in flood plains, both in the open water and the swamps (Oti, 2003; Brummet and Teugels, 2002). The species abundance is driven by the seasonal patterns.

#### 2.8 Hydrology and water quality assessment of the HIA

The Asunafo-Asutifi HIA has a significant presence of waterbodies with watersheds and riparian buffers in relatively good condition, particularly in forested areas. There are however some potential threats which could be aggravated as human population in the HIA increases over time.

<sup>&</sup>lt;sup>6</sup> Refer to annex

All the waterbodies in the Asunafo-Asutifi landscape were found to be used for domestic purposes (i.e., drinking, bathing, cooking) as is the case in most rural areas of Ghana where people rely on surface water, and shallow groundwater as their drinking water source (Yeleliere et al., 2018). All the seven waterbodies sampled were found to be a major source of water for drinking, bathing and farming for the communities through/by which they flow. The most common agricultural use of the water bodies in the HIA were rice cultivation, vegetable farming and spraying of farms including cocoa farms. Rice cultivation was observed to be done right inside the floodplain of the rivers and streams.

The increased habitat-degrading human activities in riparian buffers in off-reserve sections of some of the rivers in the landscape is a source of concern particularly with the high levels of phosphate, turbidity and coliforms observed from the water quality analysis<sup>7</sup> used for the management and investment plan for the HIA.

The analysis for dissolved oxygen concentrations for waterbodies in the landscape ranged from 2.4 mg/L to 6.13 mg/L. The dissolved oxygen is critical for the survival of all aquatic organisms (not only fish but also invertebrates such as crabs, clams, zooplankton, etc.). As dissolved oxygen levels in water drop below 5.0 mg/L, aquatic life is put under stress. The lower the concentration, the greater the stress. And if dissolved oxygen (DO) levels remain below 1-2 mg/L for a few hours, it can result in large fish kills. This is because 0-2 mg/L of DO is not enough oxygen to support life; 2-4 mg/L will support only a few fish and aquatic insects. Also, 4-7 mg/Lis good for many aquatic animals and 7-11 mg/Lis very good for most stream fish. For example, the African snakehead fish which was reported to be in the waterbodies in the landscape are air-breathing, therefore, they can survive hypoxic conditions as early as late juvenile stages (USEPA, 2002).

Turbidity measurements for waterbodies in the landscape ranged from 24NTU (Nephelometric Turbidity Unit) in the Bia River to 188NTU in River Bontwi. For drinking water purposes, both Ghana Standards and the WHO set 5NTU as the maximum. All the waterbodies were over the 5NTU limit. This situation is not unusual to this landscape as Ansa-Asare and Gordon (2012) reported the mean turbidity levels in Densu Basin and that of Ayensu and Birim basins all exceeded WHO standards for domestic use. Typically, turbidity increases sharply during and after a rainfall when sediments are carried into the waterbody. Also, high levels of turbidity can be

<sup>&</sup>lt;sup>7</sup> Refer to Annex

attributed to poor farming practices that lead to siltation of the river during runoff (Karikari and Ansa-Asare, 2006).

The range for phosphate recorded for the waterbodies ranged from 1.18mg/L to 1.75mg/L, which is above the acceptable maximum level of <0.3mg/L set by WHO. Sources of phosphate include animal wastes, sewage, detergent, fertilizer, and disturbed land. This could indicate the impacts of farming and other human activities on the water bodies in the HIA. Nitrate levels recorded in the waterbodies was significantly low for all the rivers and streams. The highest measurement of 0.6mg/L was recorded for a section of the Ayum River which is very close to a cocoa farm. For drinking water, 10mg/L is the acceptable maximum level. Concentrations over 10mg/L could impact negatively on the freshwater aquatic environment.

The alkalinity of waterbodies in the landscape ranged from 18mg/L for River Bontwi in the Goa watershed to 32mg/L in the Ayum River. These values are well within the WHO acceptable limit of 200 mg/L. Hardness of the waterbodies ranged from 36mg/L for River Bontwi and 76mg/L for River Aboabo. The WHO sets 500mg/L as the highest acceptable limit for hardness for drinking water. The greater the hardness, the harder it is for toxic metals to be absorbed through the gills (Casiddy et al., 2001).

For coliforms, the World Health Organisation (WHO) and Ghana Standard Authority set acceptable limits of 0 cfu/100 ml of total coliforms as acceptable for drinking purposes. However, the values recorded from the total coliform analysis are all above 0 cfu/100 ml and actually very high, making the water unsafe for drinking. This high levels of total coliforms in the study areas are not particularly unusual to the area as Yeleliere *et al.*, (2018) in their 'Review of Ghana's water resources: the quality and management with particular focus on freshwater resources' indicated that almost all surface waters are contaminated with either *Escherichia coli*, faecal coliforms, total coli or total coliforms or all, particularly in surface water. Total coliforms are a major indicator of the general sanitary quality of water (EPA GHANA, 2002). High coliform numbers may be attributed to sewage, land and urban run-off and domestic wastewaters.

Kwaansa-Ansah et al., (2017) reported that samples of fish, cassava and water taken and analysed from Kenyasi, also in the HIA landscape were not safe for consumption since they recorded higher values of cyanide concentrations.

Table 9: Uses of water bodies in the study area for the management and investment plan

River Water Use Watershed
---------------------------

Ayum 1	Domestic; Agricultural, including spraying and irrigation; Fishing	Ayum
Ayum 2	Domestic; Agricultural, including spraying and irrigation; Fishing	
Aboabo River	Washing bay; Domestic; Agricultural	
Goa	Domestic; Agricultural, including spraying and irrigation; Fishing	Goa
Abrensene	Domestic; Agricultural, including spraying and irrigation; Fishing	
Bontwi	Domestic; Agricultural, including spraying and irrigation; Fishing	
Bia	Domestic; Fishing; Agricultural	Bia

#### 2.9 Ecologically and Culturally Sensitive Areas in the HIA

The landscape is replete with unique habitats of ecological, cultural, and historical significance. Some of the significant culturally sensitive areas in the landscape include the Apomasu shrine in Compartment 152 of Asukese Forest Reserve belonging to the natives of Atronie and Ntotroso, a shrine in Compartment 36 of the Ayum Forest Reserve belonging to the natives of Ayomso, the Obuoho shrine located in Compartment 114 of the Subim FR, belonging to the natives of Fawohoyeden. Aside the sacred groves, there are pools such as the one on the Fetel Stream in Compartment 21 of the Bia Tano Forest Reserve that used to be used by elephants for bathing.

Outside the forest reserves there are other key sensitive areas that require better management and protection in the future. Some of the major rivers and streams drain farmlands and cocoa areas within the landscape with marshy areas that are serve critical needs for local communities. However, some of these sensitive areas are exposed to degradation through human activities and are also subjects of changing management objectives.

#### 2.10 Activities/Interventions in Asunafo – Asutifi HIA

#### 2.10.1 Proforest Production Landscape Programme (PLP)

The Production Landscape Programme (PLP) is aimed at helping companies and other stakeholders throughout the agro-commodity production landscape to align with national policy processes to address challenges such as deforestation, child labour, low productivity, smallholder inclusion, access to land, and gender equality inherent in agro-commodity production. The PLP is a three-year programme being implemented in Ghana, Cameroon, Liberia, Indonesia and China, with funding support from the UK Aid through the Forest Safeguards implementation & monitoring report

Governance, Markets and Climate (FGMC) Programme to help companies align with national initiatives to reduce deforestation and improve social and environmental outcomes of agricultural commodity production. The implementation of the PLP in Ghana, provided the opportunity for Proforest to get actively engaged in the production landscape, bringing on board its vast experience and expertise in responsible sourcing and responsible production principles and approaches to facilitate the development of the Asunafo-Asutifi Landscape Programme.

#### 2.10.2 Mondelez/UNDP Cocoa Life Programme (CLP)

The Cocoa Life Programme (CLP) was launched in 2012 to empower at least 200,000 cocoa farmers and reach one million community members. This effort builds on the Cadbury Cocoa Partnership, which was founded in Ghana in 2008. The programme has three areas of intervention namely: sustainable cocoa farming businesses, empowerment of cocoa communities and forest protection and restoration. Programme activities are currently being implemented by Agro Eco through the cooperative societies of the Asunafo North Municipal Cooperative Cocoa Farmers and Marketing Union. Specific areas of programme intervention include farming, community development, additional livelihood, youth development and environmental sustainability. The Asunafo North Union has 67 primary cooperative societies of which 41 are directly linked to the CLP. Through Cocoa Life, Mondelez will lead project implementation and contribute \$5 million USD over five years to the program. The joint action plan will be executed across key Hotspot Intervention Areas, focusing on:

- Mapping all land uses, including cocoa farms
- Implementing climate smart cocoa practices to increase yields and sustainability
- Improving access to finance to foster good practices by farmers and communities
- Legislative and policy reform to support program implementation
- Coordination and measurement, reporting and verification

#### 2.10.3 Solidaridad Cocoa Rehabilitation and Improvement Project (CORIP)

Funded by the Embassy of the Kingdom of the Netherlands and supported by the Ghana government, the Cocoa Rehabilitation and Improvement Project (CORIP) continues to intensify its operations in the cocoa rehabilitation and replanting programme. This is meant to assist farmers to rehabilitate and replant moribund and diseased cocoa farms. Rehabilitation and replanting of over-aged cocoa trees with hybrid cocoa seedling, plantain suckers and economic shade trees is ongoing in parts of the landscape under the supervision of Cocoa Health and

Extension Division (CHED) of COCOBOD. The CORIP-Ghana when fully adopted and implemented in the Asunafo-Asutifi HIA was to lead to increased productivity and improved tree cover as the aspect of inter-planting the cocoa seedling with indigenous (15 to 18 permanent shade trees per hectare as recommended by COCOBOD) will provide shade and protection to the young cocoa tree.

#### 2.11 Restoration Activities

Restoration consists of activities that lead to tree planting in on-reserves and off-reserve areas. Under the emission reduction programme three main restoration activities are recognised in the HIA namely: Modified Taungya System (MTS), Enrichment Planting and Trees on Farm (ToF).

# 2.11.1 Modified Taungya System (MTS)

This is a system of agroforestry practice where farmers from fringe communities of Degraded Forest Reserves are allocated degraded areas on reserve to undertake plantation development. In this system, farmers provide labour for the site preparation, pegging, planting and tending of the plantation. The Forestry Commission provides logistics (including pegs, tree seedlings and some other farming tools as well as protective clothing) and technical support to the farmers. Farmers are allowed to grow food crops along with the tree seedlings and harvest the crops for themselves whiles tending the tree seedlings for three to four years when tree canopy closes and crop production becomes impossible under the shade. A Benefit Sharing Plan (BSP) has been instituted for the MTS with a proportion of 40%: 40%: 15%: 5% to Farmers, Forestry Commission, Community and Traditional Authorities respectively.

The selection of a community or farmer group for the MTS were based on the following criteria among others:

- I. <u>Proximity to the planting site</u>: Since the plantation establishment is labour intensive especially during activities such as site preparation, selection of communities or farmer group is based on their proximity and thus those fringing the Forest Reserves are selected. Another reason is that communities are responsible for ensuring that the plantation and the Forest Reserve as a whole is protected from wildfire, illegality, etc. and so communities fringing the reserve are mostly selected.
- II. <u>Willingness to participate</u>: As per the Benefit Sharing Plan, proponents are responsible for their individual roles, thus it requires a willing farmer or a community who understand

- and are willing to invest and wait for the returns in a long term. Some farmers would prefer to be paid for their labour and forfeit future returns.
- III. <u>Previous experience</u>: With the implementation of MTS in Ghana nearing two decades, the FC has had myriad interactions and engagements with communities fringing Forest Reserves and have institutional memory of committed communities based on their past performance. Thus, the selection criteria of farmers also include past community performance in MTS establishment including their ability to protect previous plantation stands established.
- IV. <u>Ability to work on the farm:</u> Selection of farmers are also based on their age and health conditions. Strong adults and youth are preferred regardless of the gender.

## 2.11.2 Enrichment Planting

Enrichment planting was undertaken in a fairly degraded forest with the aim of increasing tree cover by planting tree seedlings within the forest. This plantation model has introduced valuable species to degraded forests without the elimination of valuable individuals already present. In Asunafo - Asunafo HIA, the Goaso Forest District manages Enrichment Planting activities. In Enrichment Planting, strips of 5-6-meter width are cut through the degraded portions of the compartment along which tree seedlings are planted and nurtured to increase tree density. This work is done under the supervision of Forestry Commission.

#### 2.11.3 Trees on farms (ToF)

This system of carbon stock enhancement focuses mainly on cocoa farms in off-reserve areas that are unshaded or not fully shaded according to the right regime. Farmers are supported and have incorporated trees in their farms to ensure sustainable yield whilst at the same time contributing to climate change mitigation. By incorporating trees on their farms, they contribute to carbon stock enhancement, which serves as a carbon sink.

In executing this model, COCOBOD and private sector cocoa companies support ToF implementation since it falls directly into their remit although under strong coordination and partnership with the Forestry Commission. Farmers benefit from agricultural extension services as well as supervision and logistical support. In this HIA, Goaso Forest District, COCOBOD District, and Mondelez are leading ToF.

## 2.12 Climate- Smart Cocoa

Climate-Smart Cocoa (CSC) consists of farm-level activities that lead to increased resilience, carbon sequestration and general improvement in the livelihood of farmers. At this, a number of REDD+ partners in the HIA including COCOBOD and the private sector cocoa companies undertake climate-smart related activities. The Ghana Cocoa Board generally term their version of CSC as Productivity Enhancement Programme (PEP). COCOBOD since 2017 has rolled out the PEPs to shore up cocoa production in the country and consolidate its position as the leading producer of premium quality cocoa beans in the world. The objective of the PEPs is to roll out a set of measures that will improve productivity per hectare and increase cocoa production levels well above 1 million metric tonnes per year (versus an average of 800,000 tonnes per year over the last ten years). The PEPs mainly entail measures to sustainably increase plant fertility; develop irrigation systems; rehabilitate aged and disease-infected farms; increase warehouse capacity; and create an integrated farmer database. Some of the activities under PEP include the following:

- 1. Cocoa Rehabilitation Programme
- 2. Cocoa Diseases and Pest Control Programme (CODAPEC)
- 3. Cocoa HiTech (Fertilizer) Programme
- 4. Free Hybrid Cocoa Seedling Distribution
- 5. Artificial Hand Pollination
- 6. Mass Cocoa Pruning
- 7. Cocoa Management System (CMS)
- 8. Irrigation

#### 1. Cocoa Rehabilitation Programme

Under this programme, COCOBOD bears the full cost of the two-year rehabilitation process which involves the cutting of cocoa trees affected by the Cocoa Swollen and Virus Disease (CSSVD), treating whole farms and replanting them with disease-tolerant, early bearing, and high yielding cocoa hybrid cocoa seedlings as well as complementary plantain suckers to provide temporary shade for the young cocoa seedlings and recommended desirable shade tree species to provide permanent shade for the newly established cocoa.

# 2. Cocoa Disease and Pests Control (CODAPEC)

COCOBOD introduced the CODAPEC programme (Mass Spraying) in 2001/2002 to control black pod disease and mirids (capsids) to prevent their effects on cocoa production. The programme comes at no cost to the farmer. Only mapped farms in good condition are considered under this exercise. COCOBOD takes full responsibility of carting chemicals to the regions and districts for onward distribution to farmers through various task forces in districts and communities. The chemicals are allocated to farmers to arrange with supervisors of spraying gangs to plan spraying schedules to spray their farms. There are 2 components involved:

## Capsid control

- A 7-member spraying gang (supervisor inclusive) ensures two (2) rounds of insecticides application in April/May and September/October respectively.
- ii. Cocoa farmers are then expected to complement the first two (2) rounds with additional two (2) rounds in June and December within a cropping year.

## • Black pod Control

- The first three (3) rounds of fungicides application spraying are carried out between 3 4 weeks' intervals by COCOBOD in June, July and August/October.
- ii. Cocoa farmers are encouraged to work closely with the gang to identify which periods within the intervals to complement with additional three (3) rounds application of the fungicides.

## 3. Cocoa HiTech Programme

Management of Ghana Cocoa Board (COCOBOD) re-introduced the Subsidized Fertilizer Programme following evidence of widespread theft, nepotism, favoritism diversion and smuggling which characterized the then 'Free Fertilizer Programme' some years ago. The aim of the fertilizer distribution was to restore soil nutrients depletion to enable a smooth process during cocoa production. The Subsidized Programme, which makes use of the private sector in the distribution processes, seeks to ensure availability, equity, and transparency. The introduction of this new scheme, with active private sector participation, has also helped to create jobs to boost economic growth in the country. Generally, the Cocoa HiTech Programme has a number of benefits including:

 cutting off the needless politicization, nepotism and theft that hitherto characterized the distribution of fertilizers.

- stimulating an industry that is one of Ghana's top earners of foreign exchange and accounts for about 7 percent of gross domestic product.
- eliminating market distortions as well as steps to map cocoa farms and soil, improving sector management, upgrading ports and storage facilities and rehabilitating ageing trees.
- enhancing access of the ordinary cocoa farmer to the right fertilizer which will help stimulate productivity and increase livelihood.
- promoting a subsidized programme, which makes use of the private sector in the distribution processes, ensures availability, equity, and transparency.

The mode of distribution of the farm inputs is done through the following processes:

- Farmer based Cooperatives are formed, in order to facilitate equitable distribution of fertilizers. Each farmer must belong to a community farmer based corporative.
- Cooperatives then must apply for the subsidized fertilizers at COCOBOD. Farmers can therefore apply through these approved farmer-based cooperatives.
- Farmers are given a one-year moratorium for the payment of the subsidized fertilizers.

## 4. Free Hybrid Cocoa Seedling Distribution program

Every year, Ghana Cocoa Board (COCOBOD) through the Seed Production Division (SPD) raises disease-tolerant hybrid cocoa seedlings for distribution to farmers free of charge. The initiative is aimed at increasing cocoa production and incomes of cocoa farmers.

Distribution of the seedlings to farmers is mostly done from May – July every year to enable farmers plant them. The mode of distribution takes the following process:

- The seedlings are raised by the Seed Production Division (SPD) at over 380 nursery sites established in communities across the cocoa regions.
- The Cocoa Health and Extension Division (CHED) distributes the seedlings using farmer data.

## 5. Artificial Hand Pollination Programme

Cocoa Artificial Hand Pollination started in 2017 against the background that cocoa is naturally pollinated by insects called midges, but with only an average of 10-20% of flowers being pollinated, whilst about 80-90% is aborted. The hand pollination exercise was originally restricted to seed-gardens but has now been extended to farms to boost yield. The selection

criteria of cocoa farms for hand-pollination include hybrid farms; farms that are between 8-20 years; farms free from Cocoa Swollen-Shoot Virus Disease (CSSVD); and accessibility. In addition, farmers must be willing to maintain their farms by brushing regularly, pruning, controlling pests and diseases, as well as the willingness and preparedness to apply the required amount of fertiliser to help achieve the desired results of increased productivity. The artificial hand pollination exercise has been undertaken in some farms and is still ongoing at a steady rate within the Asunafo-Asutifi landscape.

- The processes involved are detailed below: A farm earmarked for pollination must be pruned two months before it is pollinated
- Transfer of pollen grains is aided by forceps and containers
- Application of fertilizers is essential to support pod setting and development

## 6. Mass Cocoa Pruning Programme

A strategy to prune all productive cocoa across all cocoa growing regions and districts. To this end COCOBOD has supplied 100,000 motorized pruners to various farmer cooperatives to encourage pruning and weeding/slashing as pruning is the master key that unlocks flowering in cocoa to aid flowering and pod setting. It also helps to reduce the incidence of pests and diseases that affects cocoa farms.

## 7. Cocoa Management System (CMS)

Popularly known as Cocoa farmer census is a program under which all cocoa farmers are enumerated with their data captured including useful sociodemographic characteristics. Their farm sizes and other farm characteristics are also captured. This data will eventually be the platform upon which essential services like cocoa farmers pension scheme would be rolled out for farmers by COCOBOD

## 8. Irrigation

Due to climate change and its devastating effects COCOBOD has embarked on an aggressive irrigation programme to bring irrigation to the farm gate of the ordinary cocoa farmer as a climate change mitigating and coping strategy. To this end a lot of boreholes have been sunk and solar powered to irrigate some clusters of farms in the various district. Plans are far advanced to dam some big rivers in the cocoa districts for irrigation purposes.

#### 2.13 Wildlife Conservation and Protection

The Wildlife Division of the Forestry Commission has a mission to ensure conservation, sustainable management and development of Ghana's wildlife resources for socio-economic benefit to all segments of society. Specially, the Division has adopted the following strategies:

- Protect and develop Ghana's permanent estate of wildlife-Protected Areas (PAs).
- Promote management and development of wildlife outside wildlife-Protected Areas.
- Develop Eco- tourism potentials of the PAs.
- Promote the development of wildlife based enterprises.
- Develop linkages with other agencies and NGOs whose activities impact wildlife.
- Assist local communities to develop and manage own reserves
- Foster closer collaboration with communities closer to PAs through the promotion of community resource management areas (CREMA).
- Promote public awareness and education on wildlife management issues.

In line with the above, in the Asunafo–Asutifi HIA, the Wildlife Division at the district level embarks on a number of activities including community education and sensitization, as well as patrolling and monitoring of forest reserves for biodiversity protection and conservation.

## 2.14 Some key project outputs in the Asunafo-Asutifi HIA

- I. Development of the Asunafo-Asutifi landscape governance structure and systems leading to MoU & Partnership formation.
- II. Draft Management and Investment Plan for the HIA
- III. Developed National Climate Smart Cocoa Standard with the Government of Ghana, Civil Society and Cocoa Companies.
- IV. Designed Landscape level Monitoring, Reporting and Verification systems that align with the Ghana Cocoa Forest REDD+ Program methodology.

The outcomes of the project include measurable reductions in deforestation, enhanced community resilience against climate change, significant increases in most farmers' yields and incomes, and the marketing of deforestation-free cocoa beans.

#### 3.0 INSTITUTIONAL SETUP FOR IMPLEMENTING GCFRP ACTIVITIES

NRS has put in place an inclusive and participatory approach for the implementation of all activities. In a broader sense, the main institutions implementing the REDD+ and have interest in environmental and social management include:

- Ministry of Lands and Natural Resources (MLNR);
- Ministry of Food and Agriculture (MOFA);
- Ministry of Environment, Science, Technology and Innovation (MESTI)
- Forestry Commission (FC): National REDD+ Secretariat (NRS)/Climate Change
   Directorate (CCD), Forestry Services Division (FSD), Resource Management Support
   Centre (RMSC);
- Ghana Cocoa Board;
- Metropolitan, Municipal and District Assemblies (MMDAs);
- Environmental Protection Agency (EPA);
- World Bank and other donors.
- Traditional Authorities
- Cocoa Research Institute of Ghana (CRIG)
- Participating Civil Society Organizations (CSOs) / Non-Governmental Organizations
   (NGOs)
- Participating Private Companies and their representatives in-country
- Community members and farmer groups

Table 10: Organizations/Institutions and Partner Agencies involved in the GCFRP implementation

NAME OF			
ORGANIZATION /	CORE CAPACITY AND ROLE		
PARTNERS			
	Forestry Commission (FC) is the government institution responsible for		
Forestry Commission	the sustainable management of Ghana's forest and wildlife resources.		
of Ghana	Forestry Commission and COCOBOD set the national framework and		
OI Glialia	developed an enabling cocoa policy and strategy around environmental		
	sustainability for this project. The Climate Change Directorate of the FC		

ORGANIZATION / PARTNERS  was established in 2007 with a mandate to manage forestry- initiatives related to climate change adaptation and mitigatic including REDD+. It hosts the National REDD+ Secretariat, wh responsible for coordinating Ghana's REDD+ process. The sec	on, hich is ctor urces		
was established in 2007 with a mandate to manage forestry- initiatives related to climate change adaptation and mitigation including REDD+. It hosts the National REDD+ Secretariat, when the stable including REDD in the stable in the stable including REDD in the stable in the stable in the stable in the stable including REDD in the stable including REDD in the stable including REDD in the stable	on, hich is ctor urces		
initiatives related to climate change adaptation and mitigation including REDD+. It hosts the National REDD+ Secretariat, when the secretariat is a second control of the secretariat including REDD+.	on, hich is ctor urces		
including REDD+. It hosts the National REDD+ Secretariat, wh	hich is ctor urces		
	ctor urces		
responsible for coordinating Ghana's REDD+ process. The sec	urces		
ministry for the FC is the Ministry of Lands and Natural Reso			
(MLNR). In partnership with Ghana's Cocoa Board, the FC is r	responsible		
for this programme, including its design, management, and	for this programme, including its design, management, and		
implementation.			
MLNR is the sector Ministry to which the Forestry Commission	on reports.		
Ministry of Lands and  It is also responsible for coordinating and implementing Gha	ina's Forest		
Natural Resources Investment Programme (FIP). The Minister of the MLNR chai	irs the		
(MLNR) National REDD+ Working Group (NRWG) which is an intersec	ctoral body		
that provide oversight, Coordination and Management of the	e GCFRP.		
Ghana Cocoa Board (Cocobod) is a co-proponent of the GCFF	RP with the		
Forestry Commission and together they co-lead the program	nme		
Ghana Cocoa Board implementation. Cocobod is the government institution resp	oonsible for		
the regulation and management of the cocoa sector. Cocobo (COCOBOD)	od serve as		
co-chair, with the Forestry Commission on the GCFRP Joint C	Coordination		
Committee to provide strategic coordination and management	ent for		
implementation of the programme			
Ministry of MESTI is the sector ministry with responsibility to formulate,	, develop,		
Environment, Science implement, monitor and evaluate environmental policies in o	Ghana,		
and Technology including the National Climate Change Policy. MESTI has a se	eat on the		
(MESTI) NRWG and is a key partner on all aspects of REDD+.			
MOFA is represented on National REDD+ Working Group (NF	RWG) and is		
Ministry of Food and responsible for ensuring that extension services and interver	ntions		
Agriculture (MOFA) related to food and cash crops including oil palm and citrus a	align with		
the goals of Ghana's Cocoa Forest REDD+ Programme.			

ORGANIZATION / PARTNERS  EPA is the National Focal Point for United Nations Convention on Climate Change (UNFCCC) and is responsible for all National Protection Agency (EPA)  Communication to the UNFCCC. EPA ensures that the programme's accounting is reflected in the national accounting. It also hosts Ghand Climate Change Data Hub, which supports elements of data management and registry.  FORIG is a research institute under the Council for Scientific and Industrial Research (CSIR) conducting research on forests and forest products for social, economic and environmental benefits of society.	a's			
EPA is the National Focal Point for United Nations Convention on  Climate Change (UNFCCC) and is responsible for all National  Communication to the UNFCCC. EPA ensures that the programme's  accounting is reflected in the national accounting. It also hosts Ghand  Climate Change Data Hub, which supports elements of data  management and registry.  FORIG is a research institute under the Council for Scientific and  Industrial Research (CSIR) conducting research on forests and forest	a's			
Environmental  Protection Agency  (EPA)  Climate Change (UNFCCC) and is responsible for all National  Communication to the UNFCCC. EPA ensures that the programme's  accounting is reflected in the national accounting. It also hosts Ghan  Climate Change Data Hub, which supports elements of data  management and registry.  FORIG is a research institute under the Council for Scientific and  Industrial Research (CSIR) conducting research on forests and forest	a's			
Protection Agency  (EPA)  Communication to the UNFCCC. EPA ensures that the programme's accounting is reflected in the national accounting. It also hosts Ghan Climate Change Data Hub, which supports elements of data management and registry.  FORIG is a research institute under the Council for Scientific and Industrial Research (CSIR) conducting research on forests and forest	a's			
(EPA)  accounting is reflected in the national accounting. It also hosts Ghand Climate Change Data Hub, which supports elements of data management and registry.  FORIG is a research institute under the Council for Scientific and Industrial Research (CSIR) conducting research on forests and forest	a's			
Climate Change Data Hub, which supports elements of data management and registry.  FORIG is a research institute under the Council for Scientific and Industrial Research (CSIR) conducting research on forests and forest	a's			
management and registry.  FORIG is a research institute under the Council for Scientific and  Industrial Research (CSIR) conducting research on forests and forest				
FORIG is a research institute under the Council for Scientific and  Forestry Research  Industrial Research (CSIR) conducting research on forests and forest				
Forestry Research Industrial Research (CSIR) conducting research on forests and forest				
Institute of Ghana products for social, economic and environmental benefits of society.				
(FORIG) FORIG advises the Joint Coordinating Committee (JCC) and provide				
technical guidance on the implementation of field activities and				
development of appropriate systems for the success of the programs	ne.			
CRIG is a subsidiary of Cocobod established as a center of excellence	for			
Cocoa Research Institute of Ghana developing sustainable, cost effective, socially and environmentally				
acceptable technologies for the cocoa industry. CRIG is responsible for	or			
(CRIG) all cocoa research that provides information and advice on matters	all cocoa research that provides information and advice on matters			
relating to the production of cocoa and other mandate crops				
The National House of Chiefs is a body of elected representatives fro	m			
Ghana's Regional Houses of Chiefs that is recognized by the				
Constitution. It is charged to advice on issues related to culture and				
National House of chieftaincy and works towards the codification of customary law. The	جَ			
Chiefs national house of chiefs works with the programme to liaise with				
Paramount chiefs that have jurisdiction over landscapes within the				
programme area. They play critical role in the implementation of the				
Grievance Redress Mechanism and will also provide guidance on issu	es			
related to benefit sharing.				
Solidaridad is an international civil society organization with over 50				
Solidaridad years of experience in developing solutions to make communities mo	re			
resilient. They promote sustainable production, inclusivity and				

NAME OF	ME OF			
ORGANIZATION /	CORE CAPACITY AND ROLE			
PARTNERS				
	agricultural service provision for small and medium enterprises. They			
	also work in market integration for smallholders, food security and			
	nutrition, climate-responsiveness, and community development, in			
	collaboration with farmers, miners, workers and local communities.			
	WCF promotes a sustainable cocoa economy through economic, social			
	and environmental development in cocoa-growing communities. It is			
	organizing an industry commitment to end deforestation and forest			
Marid Casas	degradation. The initiative will develop in consultation with the relevant			
World Cocoa	cocoa producing country governments, farmers and farmer			
Foundation (WCF)	organizations, civil society organizations, development partners, and			
	other stakeholders, measures to end deforestation and forest			
	degradation, while improving the livelihoods of smallholder farmers			
	working in the cocoa supply chain.			
Droduce Duving	PBC is one of the biggest licensed cocoa buying companies (LBCs) in			
Produce Buying	Ghana, and has the greatest geographical presence, being present in			
Company (PBC)	every village/society.			
	One of the largest snack companies in the world with global net			
	revenues of approximately \$28.7 billion in 2021. They hold the #1 global			
	position in biscuits (cookies and crackers) and #2 in chocolate, while are			
	growing rapidly in baked snacks. They also make and sell gum & candy			
	as well as various cheese & grocery and powdered beverage products in			
Mandalar	certain markets. They have operations in more than 80 countries and			
Mondelez	employ around 80,000 in their factories, offices, research &			
International	development facilities and distribution activities around the world.			
	Mondelēz International's ultimate goal is to sustainably source all the			
	company's cocoa supply, mainly via Cocoa Life. By working in			
	partnership with farmers, NGOs, suppliers and government institutions,			
	Cocoa Life is part of Mondelez International's Impact for Growth – a			
	commitment to driving business growth with positive change in the			

NAME OF	ME OF			
ORGANIZATION /	CORE CAPACITY AND ROLE			
PARTNERS				
	world. Through Cocoa Life, Mondelez will lead project implementation			
	and contribute \$5 million USD over five years to the program.			
	UNDP is the UN's global development network, an organization			
	advocating for change and connecting countries to knowledge,			
	experience and resources to help people build a better life. In Ghana,			
	UNDP supports national efforts and capacity building for sustainable			
UNDP	human development in line with Ghana's own development strategies.			
UNDP	In line with Ghana's Coordinated Program of Economic and Social			
	Development Policies (CPESDP) for 2017-2024, which is anchored in the			
	sustainable development goals (SDGs), the UN Country Team developed			
	and adopted the United Nations Sustainable Development Partnership			
	(UNSDP) 2018-2022.			
	TBG in Ghana works towards the sustainable management and			
Transplac	restoration of the GCFRP landscape through inclusive decision making			
Tropenbos	and sustainable incentives involving local communities, smallholder			
	cocoa farmers, the government at all levels and the private sector.			
	Proforest is a unique, non-profit group that support companies,			
	governments, civil society and other organizations to work towards the			
	responsible production and sourcing of agricultural and forest			
	commodities. They support companies throughout supply chains to			
	have positive social and environmental outcomes in the places where			
Proforest	commodities are produced.			
Fiololest	Through consultancy work, they help companies work with their			
	suppliers to take action on sustainability by changing the way			
	commodities are produced and sourced			
	Supporting collaboration between companies and other			
	stakeholders, including peer companies, governments and civil			
	society			

NAME OF				
ORGANIZATION /	CORE CAPACITY AND ROLE			
PARTNERS				
	Developing innovative new methods, tools and guidance to build			
	capacity among companies at all stages of the supply chain			
	and manufacturers, as well as among practitioners and			
	government officials			
	Agro Eco is an independent advisory organization based in the			
	Netherlands and advises the private sector, NGOs, governments and			
	international organizations in the development of niche markets for			
	quality products. They provide support for farmer supplier group			
	organization, conversion planning, technical assistance, research,			
	preparation of grower group certification, quality programmes, market			
Agro Eco	studies and linkages between exporters and importers to advance truly			
	sustainable Agriculture and environment. Agro Eco is providing training			
	and extension services to the cocoa farmers in the landscape. They track			
	the adoption of climate smart cocoa principles and provide training to			
	trainers on key criteria. They also support Farmer Based Organization			
	development, pilot and scale up deforestation-free cocoa in the			
	landscape.			
	The HIA encapsulates all the designated Sub-HIAs and therefore			
	connects all HIA communities as though a single harmonized landscape-			
	wide governance and/or jurisdictional entity. Therefore, HMB is the			
НМВ	apex decision-making body structure of the HIA governance structure			
	and responsible for guiding and directing all HIA management decisions			
	towards a common vision in the collective good of Sub-HIAs,			
	Zones/CREMAs, CRMC and communities.			

# 3.1 Coordination of Interventions/Activities at the HIA Level

While NRS directs and coordinates implementation, the actual implementation of priority activities in each HIA rely on a consortium of stakeholders (HIA Implementation Consortium Partners) who live, work, or have investments within the landscape, and have an interest in the

area. The HIA landscape is managed by an HIA Governance Body made up of local land-users, landowners and traditional authorities who organize themselves into a government recognized Natural Resource Management (NRM) structure, like that of the CREMA (i.e., modified CREMA), which accords them the right to manage their natural resources for their benefit.

The Consortium and the HIA Governance Body put in place how best to coordinate all activities related to the programme in the HIA. The NRS and the HIA Consortium carry on a participatory process to build the HIA governance and implementation structure at each location. Following successful negotiation of HIA initiation, the programme supports the requisite steps to establish management boards, prepare HIA constitutions, and hold regular HIA governance meetings. Key decisions of the HIA Governance Board are to determine how best to make the transition to a climate-smart, no deforestation, sustainable cocoa production system in line with the development of a standard. Key activities involve landscape planning, zoning land use practices, approving CSC practices to be adopted by farmers in the HIA, financial planning and management structures, and reaching agreements with the HIA CSC Consortium. Appropriate levels of communications with all stakeholders are achieved through durbars, local FM radio announcements and other media.

# 3.2 Integration of Stakeholders in the Implementation of Interventions/Activities through the HIA Governance Structure

The HIA is designed to work in collaboration with a formal Consortium of key stakeholders, including private sector cocoa companies, NGOs and government agencies, through an established HIA Implementation Committee with representatives from both the community based HIA Management Board and the Consortium on this committee (Figure 10). The landscape is divided into a series of sub-landscape HIAs (Sub-HIAs) which together cover the area of the whole HIA. Each sub-HIA will provide localized leadership and governance within defined boundaries which reflect divisional or sub-chiefs' jurisdictions and/or appropriate environmental/geographic boundaries. Key aspects of creating or supporting Sub-HIAs are determining the boundaries, the zoning of conservation areas and development areas, as well as the creation of sub-HIA and HIA byelaws and then a Management Plan. At the landscape level, all of the Sub-HIAs have representatives on an umbrella body—the HIA Landscape Management Board. This Board has a formal relationship with the Consortium and is advised by the highest level of Patrons from the Traditional Council.

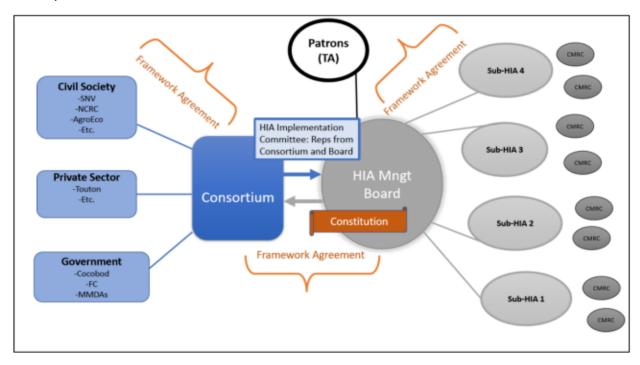


Figure 10: Collaboration within the HIA

The organization of communities for active REDD+ implementation is done at various levels (tiers) to ensure openness, inclusiveness, as well as participatory and transparent process. At the various levels (Community, CREMA/Zone, Sub-HIA and HIA), community-led leadership (Functional Units) is constituted to provide leadership. The Functional Units are the Community Resources Management Committees that provide leadership at the community level, CREMA Executive Committee that provide leadership at the CREMA level, Sub-HIA Executive Committee that provide leadership at the Sub-HIA level and HMB that provide overarching leadership at the HIA level.

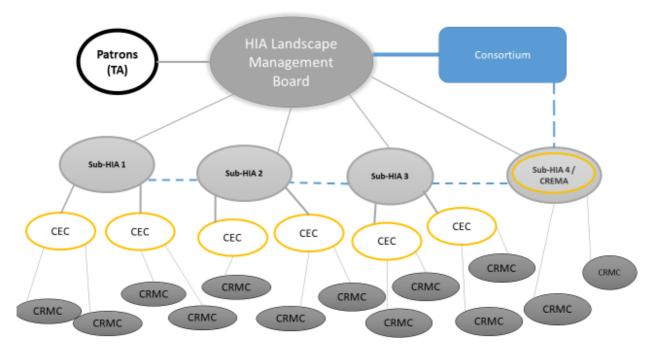


Figure 11: Tiers of the governance structure within the HIA

#### 3.3 HIA functional units

## 3.3.1 Community Resources Management Committee (CRMC)

The Community Resources Management Committee (CRMC) is the basic unit of the HIA governance structure yet most crucial in that the strength of the entire structure depends on the quality of persons forming the CRMC who direct and mobilise farmers for action at the community level. Within each constituent community of the HIA, the CRMC has a representation of all identifiable interest groups. This structure is built on existing community governance and decision-making structures and is tasked with the implementation and/or enforcement of CREMA, SUB HIA and HIA management decision within the respective communities.

## 3.3.2 Community Resources Management Area (CREMA)

Community Resources Management Area (CREMA) or Zone is the next phase of the HIA governance structure designed to achieve a landscape-wide governance structure. CREMA is defined as a geographically defined area that includes one or more communities that have agreed to manage natural resource in a sustainable manner guided by constitution and enacted by-laws. In the CREMA/Zone formation, several CRMC communities are clustered together based on commonality of traditional boundaries, proximity, cultural or traditional ties. The term zone is conveniently used to denote the cluttered area/group that is worked on to achieve a CREMA

status. This implies that areas designated as zones do not have bylaws but rather have rules and regulations to guide their operations owing to the relatively longer time and rigorous process involved in obtaining bylaws. At the Zonal level, elections are conducted to elect Zonal/CREMA Executives, known as the CREMA Executives, that have oversight responsibility over the CRMCs.

## 3.3.3 Sub-Hotspot Intervention Area (SUB-HIA)

In the HIA governance structure, the Sub-HIA is the third tier that encapsulates the CREMA and the adjoining Non-CREMA Area (NCA). In other words, several CREMAs and NCA subsume under a given Sub-HIA. The tier covers an expanse area same as, or normally larger than a CREMA area. It is managed by a Sub-HIA Executive Committee (SHEC) with equitable representation of all its constituent groupings and is responsible for decisions of collective interest. Similar to the formation of the CREMA, several zones are grouped together to form the Sub-HIAs based on political-administrative district boundaries, sizes of their communities and their population. Each sub-HIA has a seven-member SHEC who are elected from the respective CREMAs and NCAs constituting that particular sub-HIA. The Asunafo-Asutifi HIA has six Sub-HIAs: Asunafo South, Asunafo North, Asutifi North, Asutifi South, Asuokor-Ayum. Each sub-HIA is entitled to 1-2 patrons who are drawn from the traditional authorities or influential community members (Sub-Chiefs). They serve as advisers to the sub-HIA and are the final arbiters in traditional matters arising from activities within the sub-HIA. Patrons also act in making peace and unity in order to advance development within the sub-HIA.

## 3.3.4 Hotspot Intervention Area Management Board (HMB)

The HIA encapsulates all the designated Sub-HIAs and therefore connects all HIA communities as though a single harmonized landscape-wide governance and/or jurisdictional entity. Therefore, HMB is the apex decision-making body structure of the HIA governance structure and is responsible for guiding and directing all HIA management decisions toward a common vision for the collective good of Sub-HIAs, Zones/CREMAs, CRMC and communities. The HMB was set up by a conscious consideration of creating space for a balanced representation of individuals from the Sub-HIA level to be well represented on the HMB. The selection of HMB representatives is subjected to a robust, competitive electoral process involving nominations, vetting, manifesto reading, and voting by a secret ballot.

The HMB, together with the HIA functional Units including the CRMCs, CECs, SHECs, are expected to play important roles at the landscape level including but not limited to the following:

- Commits to implement 'CREMA-type' landscape planning and management processes
- Commits to building local governance institutions to manage the cocoa landscape
- Commits to supporting farmers in the adoption of climate-smart cocoa practices, with attention to gender and youth
- Commits to participate in the identification of cocoa farms in the landscape including onreserve
- Commits to participate in GCFRP activities within the landscape
- ❖ To educate communities on the importance of conservation of the natural and cultural resources and to stem further habitat degradation.

#### 4.0 STAKEHOLDER ANALYSIS

# 4.1 Stakeholder Identification and Mapping

Stakeholder mapping provides adequate understanding of the position and relevance of each stakeholder when evaluated by the same key criteria and compared to each other and also helps in visualizing the often-complex interplay of issues and relationship. Key stakeholders identified included the traditional authorities, local governance institutions, forestry offices, agriculture development departments, cocoa companies, licensed buying companies (LBCs), farmer groups, civil society organizations (CSOs) and related sectors. These were categorized into five (5) major groups: (i) public sector agencies, (ii) private sector, (iii) traditional authority, (iv) Civil Society Organizations/Non-governmental Organizations and (v) community-based actors such as farmer associations and agro-commodity producers. According to the draft Asunafo Asutifi Management Plan, a stakeholder mapping analysis was done using Mendelow's Stakeholder Mapping Matrix (1991), otherwise called the power-interest matrix to identify stakeholders conflicting elements and determine their potential role, power, and influence in the landscape as far as the implementation of GCFRP activities in the HIA are concerned.

Table 11: Stakeholder Matrix Model Explained with Implication on Programme Implementation

No	Category of	Explanation and Implication	Stakeholders in the HIA
	Matrix		
1.		They are more likely to accept what	Lands Commission
	Low Interest	they are told and follow instructions.	Office of the
	and Low	Can be largely ignored when	Administrator of Stool
	Power (LL) –	considering project planning.	lands (OASL)
	Minimal	Ethically, it is considered that	
	Effort	ignoring them may awaken their	
		interest.	
		Monitor (Minimum Effort)	
2.		Should be duly considered during	Municipal and District
		implementation phase.	Assemblies (MDAs)
	High Interest	Keep informed and not	Cocoa Forest Initiative
	and Low	underestimated.	Secretariat
	Power (HL)	Can lobby others to join forces to	Civil Society Organizations
		exert pressure	Donor Partners

3.	Low Interest	Keep satisfied and remains dormant.	•	Traditional Authority
	and High	If they become more interested, they		
	Power (LH) –	can easily become key players.		
	Keep Satisfied			
4.		Have high influence on programme	•	Forestry Commission
	High Interest	implementation.	•	National REDD+
	and High	Could inhibit the achievement of		Secretariat
	Power (HH) –	project objectives.	•	Ghana Cocoa Board
	Кеу	Manage closely	•	Ministry of Lands and
	Players/Partic			Natural Resources
	ipation		•	Ministry of Food and
				Agriculture
			•	Private sector companies
			•	Farmers and Farm-based
				Organization

Source: Asunafo Asutifi draft Management Plan being developed with support from Proforest and partners.

The tool identified the National REDD+ Secretariat of the Forestry Commission, COCOBOD and the private sector (cocoa companies) as the three most important stakeholders as far as the implementation of the GCFRP is concerned. The tool also identified the traditional authority as stakeholder with a lot of influence that must be engaged always. Important stakeholder such as the local government, MoFA, CSO, CBOs, development agencies, Farmer-based organizations, are potential key implementation partners and these must be engaged actively for the successful implementation of the programme.

#### 4.2 Public Consultations

Public consultations placed centrally to safeguards implementation of activities/interventions at both national and sub-national levels. Public consultations were organised through meetings, community engagements, trainings and workshops. A series of information sharing and consultative programmes were undertaken to enhance awareness of the program and ensure that there is shared understanding of the critical roles of key stakeholders. Stakeholders consulted included Cocoa Private Sector actors', Multi-stakeholder Policy Actors. Legislators,

MMDA's, NRWG, Traditional Authorities. A summary of public consultations that took place are detailed below:

#### Box 1: Public Consultation 1

#### **Engagement and Sensitization of Safeguards Focal Persons**

Between the periods 7<sup>th</sup>- 8<sup>th</sup> and 20<sup>th</sup>- 21<sup>st</sup> February 2018, Safeguards Focal Persons (SFP) were sensitized and trained on key global, donor and national level safeguards requirements for REDD+ implementation. The SFPs were drawn from the Regional, District and Park offices of FSD and WD. 71 SFPs were convened and trained on the requisite safeguards requirements for REDD+ implementation at Anita Hotel, Kumasi. Opinions and recommendations were also solicited from participants with regards to how best to implement REDD+ activities.

#### Box 2: Public Consultation 2

# **Engagement of community members and other stakeholders**

NRS engaged community members and other stakeholders in 10 districts within the 6 HIAs to sensitize them on REDD+ Safeguards in collaboration with CSOs within the landscapes. These engagements occurred in 10 forest districts across all the six Hotpot Intervention Areas (HIAs) Identified for the GCFRP. The districts are Sefwi Wiawso, Cape Coast (Kakum National Park Area), Kade, Bechem, Juaso, Goaso, Nkawie, Ho, Begoro and Juaboso. Participants were 850 consisting of 580 males (about 70%) and 270 females (representing about 30%). These landscape activities were done in active collaboration with some Civil Society Organizations in Ghana namely Civic Response, International Union for Conservation of Nature (IUCN) and HATOF Foundation.

#### Box 3: Public Consultation 3

# Training on SIS and FGRM for REDD+ regional and district safeguards focal persons

The Climate Change Department (CCD) organized a two-day training workshop on the functions of Ghana's REDD+ SIS and FGRM at the Forestry Commission Training Centre (FCTC) in Kumasi from 19<sup>th</sup> - 20<sup>th</sup> June, 2018 for regional and district safeguards focal persons within the High Forest Zone of the GCFRP. The selected 71 Safeguards Focal Persons (SFPs) were trained on the functions of Ghana's REDD+ SIS and FGRM. Feedback

and recommendations were solicited from the SFPs on where and how to improve the SIS and FGRM.

#### Box 4: Public Consultation 4

#### Safeguards monitoring exercise

To ensure a successful REDD+ implementation, there was the need to monitor and evaluate activities undertaken during the readiness phase and seek suggestions to effectively implement the REDD+ programme. The objective of the field visit was to get feedback from stakeholders on the effectiveness of the safeguards capacity building workshop held in 2018 to achieve effective REDD+ safeguards implementation. Another objective was to go through pre-screening exercise of sub-projects under the GCFRP with Safeguards Focal Persons (SFPs) to identify potential environmental impact. The field visit commenced on 4<sup>th</sup> of March and ended on 15<sup>th</sup> March, 2019.

#### Box 5: Public Consultation 5

# Stakeholder Engagement on Safeguards Implementation

32 Safeguards Focal Persons across the GCFRP operational area including FSP from the Asunafo-Asutifi HIA were engaged on safeguards implementation in 2019. The engagement was to share experiences and perspectives on how SFP could deliver on safeguards mandates.

#### Box 6: Public Consultation 6

Consultative workshops to inform on tree tenure and benefit sharing plan for REDD+ 7 consultative workshops conducted in Kakum, Begoro, Kade, Sefwi-Wiawso, Juaboso-Bia, Nkawie and Juaso.

## Box 7: Public Consultation 7

# **REDD+ Awareness Creation and Sensitization of Stakeholders**

Over 15 Awareness Creation and Sensitization events were undertaken including meetings with Executive Management Team (EMT), GCFRP Launch, Safeguards workshops, TV and Radio shows etc.

# 5.0 INSTITUTIONAL SETUP AND RESPONSIBILITY FOR ENVIRONMENTAL AND SOCIAL SAFEGUARDS IMPLEMENTATION AND REPORTING

#### 5.1 Implementing institutions

NRS has put in place a robust institutional arrangement for the implementation, monitoring and reporting of safeguards in close collaboration with EPA, the National Safeguards Working Group as well as partner organizations supporting the implementation of ER activities.

At the national level, Environment and Social Safeguards staff are recruited as part of the national level Project Management Unit (PMU). The PMU Safeguard Specialists are responsible for operationalizing all safeguards aspects of the GCFRP and overseeing and organizing all activities related to safeguards trainings, monitoring, and reporting within the program area. This team receives all of the safeguards information and data from the regional/district-level Safeguards Focal Points in order to review and further analyse the data as required, provide final verification, and where questions or gaps arise, work with the Regional/district level focal points to make corrections and improvements.

The national level PMU safeguards specialists play a key role in ensuring safeguards compliance and are further responsible for

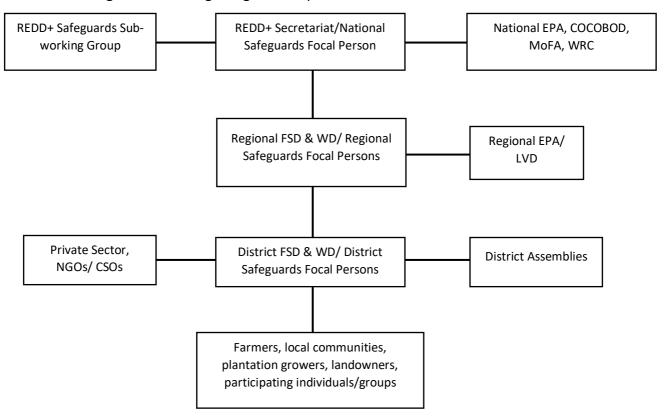
- Coordinating environmental and social safeguards across the HIAs;
- Providing leadership across the regional and district levels for the implementation of safeguards;
- Providing guidance and project level info and tools on safeguards for all stakeholders;
- Managing the environmental and social safeguard experts at ER program areas;
- Coordinating all safeguard activities with donors, implementing agencies and other potential investors; and
- Overseeing all environmental and social safeguard training and capacity building.

**At the regional and districts levels,** regional/district level Environmental and Social Safeguards Focal Points are in place. They:

work closely with the national level NRS Environmental and Social Safeguards (ESS)
 Focal Points to ensure that all environmental and social safeguards issues are incorporated into Bid and specifications documents for all sub project types;

- ensure that safeguards issues are included as part of the training at District level and contractors invited to participate;
- draft safeguards report based on collated documents and reports from district activities as part of usual regional reporting on the project;
- are the first point of contact for the district in case of any challenging issues on projectrelated safeguards - land, environmental, safety and health and draw the FC ESS Focal Point's attention in case of lack of resolution;
- collaborate with relevant authorities (chiefs and elders) and other community members and facilitate the implementation of subprojects and implementation of any other safeguards related activity; and
- perform any other related activities that may be assigned by the NRS ESS Focal Point to whom s/he will report.

Below is the diagram illustrating safeguards implementation:



### 5.2 Collaborating Institutions

NRS supervises on-ground safeguards implementation including screening and monitoring of interventions/activities captured under the Ghana Cocoa Forest REDD+ Programme. This exercise is usually done collaboratively between NRS and other key partners such as the Environmental Protection Agency (EPA) and the HIA Management Board (HMB). The EPA being the statutory regulator of the environment provides technical support to complement the efforts of the NRS. The EPA undertakes training and sensitization programmes focusing on safe handling of agro-chemicals, safety issues, and protection of natural resources including forest, biodiversity and water. The EPA collaborates with key institutions like the District Assemblies and the Department of Agriculture (under the Ministry of Food and Agriculture) in providing these services.

Also, the Ghana Cocoa Board being one of the proponents of GCFRP undertakes measures to safeguard adherence through Climate Smart Cocoa, training on safe use of agro-chemicals, compost application, training on approved/recommended agrochemicals, and on-farm biodiversity conservation. The private sector cocoa companies similarly undertake such activities as part of their commitment to safeguards implementation. The Civil Society Organizations (NGOs) /Non-Governmental Organization (NGOs), on the other hand, promote the uptake of safeguards implementation among farmers at the community level. The CSOs/NGOs regularly interface with farmers/ farmer groups on a number of capacity building activities on safe compliance. All these are done in collaboration with the Regional/District level Safeguards Focal Points.

These important contributions from the GCFRP partners result to many positive outputs including yield improvement leading to hunger and poverty alleviation, biodiversity improvement and forest protection, to mention a few.

## 5.3 Safeguards Information System (SIS)

As part of requirements from the UNFCCC for receiving results-based payment under REDD+, countries are expected to provide information on how they are addressing and respecting safeguards. In addition, the UNFCCC requirements also require that information on the implementation of the safeguards associated with REDD+ activities at sub-national and site levels is collected and provided as evidence that the safeguards have been addressed and respected in

practice. This would include demonstrating that safeguards measures, processes / procedures have been applied as well as monitoring the impacts of REDD+.

Although there are no official guidelines, Parties to the UNFCCC have agreed on some broad guidance on the characteristics of a SIS. It should:

- provide transparent and consistent information that is accessible by all relevant stakeholders and updated on a regular basis;
- be transparent and flexible to allow for improvements over time;
- provide information on how all the safeguards referred to in Appendix I to decision
   1/CP.16 are being addressed and respected;
- be country-driven and implemented at the national level; and
- build upon existing systems, as appropriate.

Reliable safeguards information is important not only for achieving REDD+ in a sustainable manner but can serve possible broader sustainable development and other national policy, goals (as well as other international reporting obligations). For Ghana, which has multiple reporting commitments linked to relevant agencies/initiatives (e.g., Cancun, FCPF Carbon Fund, Green Climate Fund, national and other safeguards) an SIS that is able to provide information to all of them, is a cost-effective approach. A comprehensive review of policies/laws/ regulations has been undertaken as part of the development of the SIS (safeguards information needs of the SIS), specific indicators and criteria were developed to serve as a basis for implementing and monitoring safeguards (Policies, Criteria and Indicators (PCIs)).

In the case of the Cancun safeguards, Ghana has determined 'what type' of information is needed to demonstrate whether they are being addressed and respected. This has been done in accordance with Ghana's clarification of the Cancun safeguards. It is worth noting that the clarification specifies how the general principles outlined in the Cancun safeguards translate into specific principles and objectives that are to be followed and promoted in the context of the implementation of REDD+ interventions in Ghana, and which are anchored in the country's policies, laws and regulations (PLRs). The clarification, interpretation or description was an essential step in the design of an effective safeguard governance framework for REDD+ for two reasons:

- It is one of the foundations of the Safeguard Information System (SIS) as it is key to determining the types of information that are to be gathered by the SIS; and
- It is central to the preparation of the summary of information, as it helps to determine
  the information that should be provided to the UNFCCC to demonstrate how the
  safeguards are being addressed and respected.

Ghana's approach to the development of safeguards Principles, Criteria and Indicators (PCIs) within the country's context involved the identification of key elements from existing mandatory and voluntary safeguards standards/frameworks such as the UNFCCC (Cancun) Safeguards and World Bank Operational Policies, that relate to the rights of local communities; inclusive participation of all relevant stakeholders; equitable sharing of benefits and risks; gender mainstreaming; Free, Prior and Informed Consent (FPIC); enhancement of biological diversity and ecosystem services, and other key issues that affect social and environmental performance of REDD+ programmes and/or projects.

An initial identification/drafting of PCIs was carried out by a technical team through a step-wise approach, after which the draft PCIs were subjected to stakeholder consultations at the local and national levels for feedback and finalization. The safeguard information needs of the SIS is outlined in the framework document of the SIS.

In line with this, a web-based REDD+ Safeguards Information System (SIS) has been developed to provide transparent and consistent information that is accessible by all relevant stakeholders. The web-based SIS platform provides information on how REDD+ Social and Environmental safeguards are being addressed and respected throughout implementation of the REDD+ programme. The web platform was developed after a series of engagements by stakeholders. The web platform was developed by the ICT department of FC with financial support from SNV Netherlands Development Organization under the project "Operationalizing national safeguards for results-based payment from REDD+" with funding from the German Government. The SIS web address is <a href="www.reddsis.fcghana.org">www.reddsis.fcghana.org</a>. This SIS was launched officially on 21st December, 2020. The FC has demonstrated its dedication to boosting accountability, improving livelihoods and enhancing ecosystem resilience. The launch positioned Ghana again for positive and ambitious climate mitigation and adaptation action.

Through this participatory process it was determined that Ghana's SIS will report on the information:

- 1. Cancun safeguards;
- 2. ESMF process, policy, and outcome indicators on risks, opportunities and how they are being addressed from the project to national levels;
- 3. GCFRP benefit sharing;
- 4. Co-benefits;
- 5. FGRM: Indicators on grievance redress (conflicts and resolutions);
- 6. Additional indicators that will be determined to support effective implementation, as required.

The functions of the SIS are closely linked to the institutional arrangements, as the functions may be carried out by a single, or multiple agencies/institutions. Core functions considered by Ghana are:

- Collection: process of collecting raw data through information systems and sources.
- **Compilation**: process of acquiring requested information from the relevant systems and sources.
- Aggregation: process of aggregating, into a central repository/database, the information provided by the relevant sources and systems for the purpose of analysis.
- Analysis: process of undertaking a qualitative assessment of the information in order to determine to what extent the safeguards are being addressed and respected.
- **Dissemination of information**: process of disseminating, both internally (national level) and externally (international reporting) through appropriate means (e.g., website, reports, meetings with relevant stakeholders, etc.)

The SIS is populated with information that covers all the activities being carried out by NRS and all proponents of the GCFRP. Stakeholders are continuously educated on how to access and navigate the SIS web platform. The web platform provides information on the Climate Change Directorate (NRS), its functions and mandate as well as the purpose of the SIS.

The information on the web platform has been categorized per HIA under the consultations section, with GCFRP area wide (National and Sub-national) reports and documents uploaded to the library page (publications and documents). Information that is HIA specific is uploaded and

updated under the respective HIA as and when necessary. This includes data on the governance structure set up, the REDD+ activities undertaken and feedback from stakeholders. Information on the institutional arrangements under the GCFRP is also provided.

The programmes page has been populated with information on the various activities been carried out in the HIA, by which proponent of the programme and the timeframe. The FGRM page provides stakeholders with information on what FGRM is and its modalities. The page also has feedback in the form of videos from project proponents as well as various means of contact and reporting of feedback and grievances like hotlines and forms.

A SIS mobile application is been developed by the ICT department of FC with support from SNV. This mobile app is intended to be used for project screening and monitoring, providing information on GCFRP activities as well as FGRM reception and reporting.

National REDD+ Secretariat

#### 6.0 COMPLIANCE WITH ENVIRONMENTAL AND SOCIAL SAFEGUARDS IMPLEMENTATION

A key activity under this programme is to clearly identify the associated potential environmental and social issues and concerns, both positive and negative. Thus, the potential impacts/risks of project/activities on various components of the environment and society in the HIA were identified and appropriate mitigation measures provided.

The key project activities that were screened for potential risks and for which mitigation measures were provided comprise the following:

Component One: Forest Restoration

- Modified Taungya System (MTS)
- Enrichment Planting
- Trees on farm (ToF)

Component Two: Climate smart cocoa

- Cocoa Rehabilitation
- Cocoa Diseases and Pest Control Programme (CODAPEC)
- Cocoa HiTech (Fertilizer) Programme
- Free Hybrid Cocoa Seedling Distribution
- Artificial Hand Pollination
- Mass Cocoa Pruning

Component Three: Additional livelihoods Activities/Interventions

- Train and promote economically viable and environmentally sound on-farm income diversification options:
  - Vegetable farming
  - o Bee-keeping
  - Animal husbandry

#### 6.1 Approach to the Safeguards Monitoring

Monitoring was done to ensure / verify ESS compliance under these activities. Compliance with ESS implementation is done in two parts, namely:

a) Addressing Safeguards: that is, confirming existence of National legislative instruments, policies and measures on REDD+ Safeguards. Addressing REDD+ Safeguards could also involve National Policy Reforms that aims at reducing/ mitigating social, environmental, or economic risks from REDD+ programs/project implementation.

b) Respecting Safeguards: relating to activities undertaken to ensure that program activities triggering/ relating to safeguards requirements are being adhered to, including screening of program/project activities and outputs for risks and pre-determining measures to forestall/mitigate the risks.

## 6.2 Safeguards compliance of legislature and policy reform

The GCFRP is implementing an integrated set of activities (land use, policy reform on tree tenure, climate smart cocoa, community-based livelihoods, etc.) aimed at empowering local farming communities by amplifying their voice and agency in the planning, implementation, and monitoring of program activities. This program is building on the long tradition of social forestry in Ghana whereby CREMA has long since been established for the management of natural resources. To enhance greater inclusion and active participation, the HIA consortium has signed contracts (Addendum to the Framework Agreement) with each farmer or via farmer groupings or associations and has begun the registration of all committed cocoa farmers. Furthermore, a Farmers Contract is signed between the farmer, the HIA Governance Board and the licensed buying company consortium for future purchase. All registered cocoa farmers receive a photo ID card, an executed contract and regular training. Each HIA CSC Consortium has put together a farmer engagement package that gives farmers access to the agronomic, economic and knowledge resources to be able to achieve and maintain substantial yield increases. The engagement package includes farmer's access to:

- hybrid cocoa seeds, seedlings, or other types of planting material that are recommended under the CSC Good-Practice Guidelines;
- fertilizer (organic or inorganic) and pest/disease management products so that they can reduce losses and increase productivity on farm;
- technical extension and training opportunities to enable them to understand and follow the CSC Good-Practice Guidelines, improve their practices, and increase yields;
- professionalization services or business training opportunities so that interested farmers
  can realize and maximize benefits from yield increases through improved record keeping
  and financial literacy, enhanced professional capacity, and more detailed planning of
  their farm management (Farmer Business School (FBS));

- credit facilities to support their farming practices and management decisions, and to an
  insurance product that will reduce the considerable risk of losses associated with
  changing rainfall patterns and temperatures; and
- shade tree planting material and promotion of assisted natural regeneration and maintaining mature shade trees.

#### 6.3 Tree tenure

Tree tenure is understood to refer to the bundle of rights over tree and tree products, each of which may be held by different people at different times. These rights include the right to own, inherit, dispose, use and exclude others from using trees and tree products. The concept of benefit-sharing refers to specific forms of responsibility to direct returns from the exploitation of natural resources, be they monetary or non-monetary, to various actors in the activity and the local communities, in recognition of their rights, roles and responsibilities in the activity.

The various national afforestation programs invest huge capital in creating forest estates with government, private sector, and community partnerships. However, most analyses of the underlying challenges to achieving legality in the management of off-reserve forest resources in Ghana and sustainable forest management in general conclude that 'existing tree tenure regimes is largely regarded as a disincentive to sustainable forest management' and inadequacies in the legislation and/or misinterpretations of the very complex texts relating to tree tenure and benefit sharing are at the root of the problem. Some major safeguards implications of this includes:

Tree tenure arrangements for naturally occurring forest trees outside forest reserves
where the farmers are not entitled to economically benefit from the revenue that accrue
from harvesting the trees. This is a great disincentive to encouraging shaded cocoa
farming systems and in broader agro-forestry systems.

#### **6.3.1 Mitigation measures**

Under the Forestry Component of the Natural Resources and Environmental Governance Technical Assistance (NREG TA), the Ministry of Lands and Natural Resources (MNLR) engaged the services of a firm to help design options for tree tenure regimes with accompanying benefit sharing mechanisms in Ghana in consultation with the FC and a wide range of stakeholders. The

result of this work is expected to contribute significantly to Ghana's drive at halting deforestation, enhancing its forest estate and promoting good forest governance.

The major tree management regimes considered in this exercise are based on four main categories of arrangements viz: Naturally occurring trees on-reserve; Naturally occurring trees off-reserve; Planted trees on-reserve; and Planted trees off-reserve. Tree tenure reform and fair benefit sharing reforms are anticipated in forest and wildlife policy and this study is part of the effort by the MLNR to give currency to the policy intentions. Current tree tenure and benefit sharing are, however inadequate, based on statutory legislation and/or customary laws.

Based on synthesis of the views of various stakeholders and their preferred options for tenure and benefit sharing reform, recommendations have been made on the optimal reform options for the various tree management regimes identified. Recommended reforms, which are essential to the overall success of the programme identified through the assessment of Policies, Laws and Regulations (PLRs) and their relation to safeguards requirements include:

- Passage of the Wildlife Resources Management Bill which will support effective implementation of the 2012 Forest and Wildlife Policy.
- Policy reform on tree tenure
- Policy reform on cocoa farm inputs
- Policies to address carbon transaction rights and benefit-sharing arrangements

While efforts are still underway to put in place land-use management plan and tree tenure policy reform, the Feedback and Grievance Redress Mechanism (FGRM) that has been operationalized under the GCFRP addresses issues related to these as much as possible. Another related safeguards issue identified within the GCFRP Landscape is the absence of a comprehensive national land-use plan for the country. Though the Land Use and Spatial Planning Act 2016 provides a general framework for the development of land use plans, the Act does not specifically address forested areas or agricultural lands as the focus is skewed towards urban and peri-urban planning.

As a form of mitigation, the Forest Reserve Areas are being protected against encroachment by expansionist agriculture as well as against illegal harvesting of trees. The Forestry Commission

has trained personnel to patrol the forest reserve areas. In Off-Reserve areas, extension services being provided by Agric and Cocobod extension officers are intensified and advocacy for intensification is being made as well as capacity building regarding Climate-Smart Cocoa practices are being done to reduce further deforestation outside forest reserves for agricultural purposes. These extension services as well as protection of forest is serving as a short to medium term measure whilst engagement with the Ministry of Lands and Natural Resources and the Land Use and Spatial Planning Department to elaborate clear Land Use Plan for Forest Areas.

#### 6.4 Tree registration

As agroforestry practices are being introduced to cocoa communities, trees from different species are planted on farms. Registering these trees is critical as it give farmers tree ownership and benefit financially from any revenue generated from their sale. Also registering planted trees provides farmers rights of alienation such that, should their registered cocoa tree get destroyed during the felling of economic shade trees, they will receive compensation from the timber merchant. To mitigate this action, Ghana's MLNR, along with FC, created a tree registration form to facilitate tree registration process. The cocoa and chocolate-producing companies undertook a first-of-its-kind initiative step to digitize this form into an innovative mobile application — with capability to work both on and offline. With the many sensitizations and capacity building on forest restoration, protection of existing trees and incorporating trees on farms, a major risk is the non-registration of most farmer planted trees. This in part reduces farmer confidence and trust in the rights and benefits from tree tenure being promised. Thus, the expeditious actions towards national validation and rolling out of tree registration modalities is crucial to the attainment of expected outcome.

#### 6.5 REDD+ Gender mainstreaming

Gender considerations are essential to REDD+. Gender sensitive initiatives have the potential to become a conservation, poverty reduction and climate mitigation strategy. Thus REDD+ projects are designed and implemented with a gender-sensitive perspective to be efficient and effective in decreasing the gender gap. FC partnered with the International Union for the Conservation of Nature (IUCN), to develop a roadmap that would guide the design and implementation of a gender-sensitive REDD+ strategy in Ghana, which recognizes and protects the rights and interests of women and other vulnerable groups. The National REDD+ Gender Sub-Working Group (GSWG) was established as a multi-stakeholder gender advocacy group to spearhead the

gender mainstreaming process and provide technical support in the review of REDD+ documents and processes to ensure gender sensitivity, as well as capacity building at the grassroot level. The GSWG was convened and subsequently trained in Accra, on Climate Change, REDD+ and its status in Ghana, the links between gender, REDD+ and safeguard issues and the importance of mainstreaming gender considerations into the REDD+.

The GSWG also liaises with decentralized institutions such as the district offices of key Government Agencies, District Assemblies, Traditional Authorities, Local Communities and Civil Society Organizations to implement actions at the sub-national level. The members of the GSWG who include representatives from different Ministries, Departments and Agencies (MDAs), Traditional Authorities, Local Communities, Academia, Private Sector and NGO/Civil Society Organizations also developed an operational plan and budget for the implementation of actions in the Gender and REDD+ Road Map.

In all activities undertaken by NRS, it is ensured there is at least 40% women representation. These include meetings, workshops, trainings and even constitution of committee members. The various structures that make up the HIA governance structure also ensure gender equity through free and fair processes. Per the Gender Action Plan:

- Training materials on sustainable management of forests and REDD+ are developed to be accessible to women.
- Training programmes (workshops, consultative meetings) on gender and REDD+ issues for implementing partners working on REDD+ issues are organised as part of sensitisation and education.
- NRS has identified and documented good practices and actions in other forest management / conservation initiatives that have fully and effectively integrated women and gender considerations.
- The capacity of local women in project areas are built to actively participate in REDD+ activities.
- Equal access and control are given to women and men in relation to tools, equipment,
   technology and resources needed to engage in REDD+ activities.
- NRS identified potential risks of REDD+ implementation on rights and livelihoods (with particular attention to land and natural resource use; full and effective consultation and

- participation; fair access to information, education to enable decision-making and consent; and equitable distribution of benefits).
- Local women are informed of their rights, safeguards and their capacity built to use FGRM
  or protocols systems if safeguards are violated.

#### 6.6 Uptake of Safeguards in REDD+ Programmes/Activities at the HIA Level

Generally, the mix of projects/interventions being implemented in the Asunafo-Asutifi HIA have contributed to many transformational positive impacts with minimal risks/impacts. This attests to the fact that stakeholders have taken safeguards adherence extremely seriously following the capacity building/training on safeguards in project implementation. Additionally, community members interacted with during the monitoring exercise attested to the numerous trainings / capacity building opportunities they have received from various stakeholders on a number of topics. The topics include climate-smart cocoa, farmer business school, safe handling of agrochemicals, proper disposal of agrochemicals, compost/organic fertilizer application, buffer zone protection, wildlife and forest protection, to mention a few. Again, it came to light that there has been deep involvement of local traditional systems and decision-making processes throughout REDD+ related activities fostering many impacts including community ownership and acceptance of the Ghana emission reduction programme. The rights and knowledge of local communities were observed to have been strictly respected including taboos and totems, experience/knowledge in cocoa farming and traditional conflict resolution mechanisms. It worthwhile to share that gender has been progressively integrated and mainstreamed in project implementation by the project proponents.

Furthermore, the non-carbon component of the emission reduction programme has been much emphasized. Greater number of communities have been supplied with farm inputs such as cocoa and shade tree seedlings free of charge to enhance contributions towards emission reductions and yield enhancement.

The adherence of the safeguard in the REDD+ implementation the HIA has helped to maximize both environmental and social benefits with some examples below:

- improved vegetative or tree cover in the project communities
- improved environmental integrity of the project landscape
- Lead to livelihood improvement of beneficiary communities

- improved resilience to climate change
- Encourage knowledge sharing among beneficiaries and communities
- Increased livelihood and economic activities of beneficiary communities
- Enhanced health standards
- Good time management for productive activities
- Reduced conflicts and enhance peaceful co-existence amongst community members
- Accelerated development of communities
- Improved income for farmers

Table 12: Results of monitoring of activities in the HIA

ACTIVITY	RISKS	ОР		MITIGATION MEASURES	IN	IDICATOR/ MEANS OF	COMMENTS
		TRIGGERED				VERIFICATION	
Modified Taungya	Generation of smoke	4.01	•	Biomass generated was used as firewood	•	Site observation	
System	from burning of biomass	Environmental		and also as pegs	•	Records of PPEs	
	(debris and logs) during	Assessment	•	Minimized burning of biomass as much as		provided	
	land preparation			possible	•	FGRM	
		4.04 Natural	•	Workers were required to wear suitable		operationalized	
		Habitats		Personal Protective Equipment (PPE) as			
				appropriate			
		4.36 Forests	•	A grievance mechanism was established			
				to ensure any complaints / comments			
				regarding the Project is received and			
				responded to in a timely manner,			
				providing solutions and taking corrective			
				measures as appropriate			
	Exposure of workers /		•	Minimized burning of biomass as much as	•	Site observation	
	communities to smoke			possible	•	Records of PPEs	
	generated during land					provided	
	preparation						

ACTIVITY	RISKS	ОР		MITIGATION MEASURES	INDICATOR/ MEANS O	F COMMENTS
		TRIGGERED			VERIFICATION	
			•	Fire was used only in situations where this	• FGRM	
				was effective and least environmentally	operationalized	
				damaging		
			•	Workers were required to wear suitable		
				Personal Protective Equipment (PPE) as		
				appropriate (boots and protective clothes)		
			•	A grievance mechanism was established		
				to ensure any complaints/comments		
				regarding the Project is received and		
				responded to in a timely manner,		
				providing solutions and taking corrective		
				measures as appropriate. Practically,		
				recorded grievances were checked at		
				various points including the district offices		
				of Forestry Commission and COCOBOD.		
	Reverse gains from		•	Minimized burning of biomass as much as	Site observation	
	carbon sequestration –			possible		

ACTIVITY	RISKS	ОР		MITIGATION MEASURES	INDICATOR/ MEANS OF	COMMENTS
		TRIGGERED			VERIFICATION	
	adding carbon into the		•	Fire was used only in situations where this		
	atmosphere			was effective and least environmentally		
				damaging		
	Risks of modification of		•	Environmentally sensitive sites and	Site observation	
	natural habitat			unnecessary exposure or access to		
				sensitive habitats were avoided		
			•	Sensitive sites with high erosion risk were		
				identified and were not cultivated.		
				Vegetation of such areas was maintained		
				to help control erosion as well as to		
				ensure soil stability		
			•	Planting was designed to include both		
				exotic and indigenous plants in the right		
				proportions and positions		
			•	Organic farming practices (planting		
				nitrogen-fixing species, agroforestry		
				practices, composting, application of		
				organic fertilizers) were implemented and		

**76** | Page

ACTIVITY	RISKS	ОР		MITIGATION MEASURES	IN	DICATOR/ MEANS OF	COMMENTS
		TRIGGERED				VERIFICATION	
				this helped minimize the use of inorganic			
				fertilizers and herbicides that are major			
				contributors to soil and surface water			
				quality deterioration			
			•	Labour-intensive approach using simple			
				farm tools like hoes and cutlasses was			
				employed.			
	Impacts on flora and		•	Environmentally sensitive sites and	•	Site observation	
	fauna			unnecessary exposure or access to	•	Training report	
				sensitive habitats were avoided			
			•	Planting was designed to include both			
				exotic and indigenous plants in the right			
				proportions and positions			
			•	Organic farming practices (planting			
				nitrogen-fixing species, agroforestry			
				practices, composting, application of			
				organic fertilizers) were implemented and			
				this helped minimize the use of inorganic			

ACTIVITY	RISKS	ОР	MITIGATION MEASURES	INDICATOR/ MEANS OF	COMMENTS
		TRIGGERED		VERIFICATION	
			fertilizers and herbicides that are major		
			contributors to soil and surface water		
			quality deterioration		
			Measures to correct low soil pH were		
			implemented as much as possible:		
			- Farmers were assisted to avoid the		
			use of acidifying nitrogen-based		
			fertilizers where soil pH was low as		
			part of the regular community-level		
			trainings conducted by COCOBOD		
			Extension Officers as well as other		
			institutions such the Department of		
			Agric and the Environmental		
			Protection Agency (EPA)		
			- Efficient fertilizer use considers the		
			prescribed dosage, period or timing		
			and intervals of application, and		
			release properties		

ACTIVITY	RISKS	OP		MITIGATION MEASURES	IN	DICATOR/ MEANS OF	COMMENTS
		TRIGGERED				VERIFICATION	
			•	Labour-intensive approach using simple			
				farm tools like hoes and cutlasses was			
				employed.			
	Risks of Accelerated		•	Sensitive sites with high erosion risk were	•	Site observation	
	erosion			identified and were not cultivated.			
				Vegetation of such areas was maintained			
				to help control erosion as well as to			
				ensure soil stability			
			•	Implementation of standard erosion and			
				sediment control best management			
				practices			
	Risks of Planting single		•	Planting was designed to include variety	•	Site observation	
	tree species			of both exotic and indigenous plants in	•	Records of seedlings	
				the right proportions and positions		supplied	
			•	Planned and strategized the procurement			
				of diversified seedlings			

ACTIVITY	RISKS	ОР		MITIGATION MEASURES	IN	DICATOR/ MEANS OF	COMMENTS
		TRIGGERED				VERIFICATION	
	Alterations in local		•	Promotion of buffer zones along the local	•	Site observation	
	natural water cycles/			streams to ensure their integrity and			
	hydrology			protection of other aquatic life forms.			
				The buffer reserves serve as natural filters			
				for surface runoff from the planting areas.			
				The reserves also play a major role in			
				protecting the banks of the waterways			
				from channel erosion.			
			•	Implementation of standard erosion and			
				sediment control best management			
				practices ensured throughout the project			
				cycle.			
	Risks of pollution /		•	The use of agrochemicals including	•	Site observation	
	contamination of water			inorganic fertilizers, weedicides and	•	Number of farmers	
	bodies (herbicides,			pesticides was reduced as much as		trained	
	pesticides, insecticides,			possible. Where possible, mechanical	•	Training report	
	weedicides, ash, dust)			weed control was considered instead of			
				the use of weedicides.			

ACTIVITY	RISKS	ОР		MITIGATION MEASURES	INDICATOR/ MEANS OF	COMMENTS
		TRIGGERED			VERIFICATION	
			•	Promotion of buffer zones along the local		
				streams to ensure their integrity and		
				protection of other aquatic life forms. The		
				buffer reserves serve as natural filters for		
				surface runoff from the planting areas.		
				The reserves also play a major role in		
				protecting the banks of the waterways		
				from channel erosion.		
			•	Farmers trained and provided with tools		
				to create buffer of no-spray zones in		
				farms with close proximity to water		
				body(s)		
			•	Farmers whose farms located along water		
				bodies were provided with technical		
				assistance to leave a vegetation cover as a		
				buffer zone along the water bodies.		

ACTIVITY	RISKS	ОР		MITIGATION MEASURES	IN	DICATOR/ MEANS OF	COMMENTS
		TRIGGERED				VERIFICATION	
			•	Implementation of standard erosion and			
				sediment control best management			
				practices			
			•	Organic farming practices (planting			
				nitrogen-fixing species, agroforestry			
				practices, composting, application of			
				organic fertilizers) were implemented and			
				this helped minimize the use of inorganic			
				fertilizers and herbicides that are major			
				contributors to soil and surface water			
				quality deterioration			
	Impacts of Poor site		•	Ensured good site selection taking into	•	Site observation	
	selection			consideration condition score, natural			
				regeneration potential and basal area			
	Risks of Improper		•	The use of agrochemicals including	•	Training report	
	disposal of chemical			inorganic fertilizers, weedicides and	•	Awareness creation	
	containers			pesticides was reduced as much as		materials displayed	
				possible. Where possible, mechanical			

ACTIVITY	RISKS	ОР		MITIGATION MEASURES	IN	IDICATOR/ MEANS OF	COMMENTS
		TRIGGERED				VERIFICATION	
				weed control was considered instead of	•	List of approved and	
				the use of weedicides		unapproved	
			•	Complied with the requirements of		agrochemicals	
				applicable waste management regulations		shared	
				for the management of all waste			
				generated as a result of the project			
				activities			
			•	Education and sensitization on the proper			
				disposal of hazardous waste and material			
	Risks of disposal of		•	Education and sensitization on the proper	•	Site Observation	
	polybags			disposal of polybags			
	Potential Land allocation		•	Forest Management plan was prepared	•	Forest Management	
	conflicts			for all sites to also reflect community		plan	
				expectations	•	FGRM	
			•	Technical assistance offered in land		operationalized	
				allocation	•	On-site verification	
			•	A grievance mechanism was established		with farmers	
				to ensure any complaints / comments			

ACTIVITY	RISKS	ОР		MITIGATION MEASURES	IN	DICATOR/ MEANS OF	COMMENTS
		TRIGGERED				VERIFICATION	
				regarding the Project is received and			
				responded to in a timely manner,			
				providing solutions and taking corrective			
				measures as appropriate			
	Inadequate engagement		•	Stakeholder consultations were done to	•	Engagement report	
	with local communities			identify best practices and guide	•	Forest Management	
				implementation in partnership with		plan	
				traditional authorities.			
			•	Forest Management plan was prepared			
				for all sites to also reflect community			
				expectations			
			•	Equal opportunity was given to all abled			
				bodied persons who wanted to participate			
	Poor records of primary		•	Proper records of workers are kept and	•	Records of workers	
	supply and contract			updated as appropriate			
	workers						

ACTIVITY	RISKS	ОР		MITIGATION MEASURES	IN	IDICATOR/ MEANS OF	COMMENTS
		TRIGGERED				VERIFICATION	
	Unfair allocation of more		•	Equal opportunity was given to all abled	•	On-site verification	
	lands to			bodied persons who wanted to participate		with farmers	
	families/persons/groups		•	A grievance mechanism was established	•	FGRM	
				to ensure any complaints / comments		operationalized	
				regarding the Project is received and			
				responded to in a timely manner,			
				providing solutions and taking corrective			
				measures as appropriate			
	Failure to honour MTS		•	Ensured engagement of MTS beneficiaries	•	Records of	
	benefit arrangement			on the right percentages due them.		engagement	
	Low percentage of		•	Equal opportunity was given to all women	•	Records of farmers	
	women accessing lands			who wanted to participate			
	Unavailability and		•	Workers were required to wear suitable	•	Records of PPE	
	no/limited use of			Personal Protective Equipment (PPE) as		supply	
	personal protective			appropriate.	•	Confirmation with	
	equipment		•	Education and sensitization were done on		workers	
				the need for and proper usage of PPEs			

ACTIVITY	RISKS	ОР		MITIGATION MEASURES	IN	IDICATOR/ MEANS OF	COMMENTS
		TRIGGERED				VERIFICATION	
	Limited awareness		•	Design and implementation of awareness			
	creation programs on			creation programs to educate persons on	•	On-site verification	
	health and safety			protecting workers' health and safety		with farmers	
	including chemical			including paying attention to chemical	•	Confirmation with	
	handling.			handling was done		workers	
			•	Workers were required to wear suitable			
				Personal Protective Equipment (PPE) as			
				appropriate.			
Enrichment Planting	Improper disposal of	4.01	•	Education and sensitization on the proper	•	Site Observation	
	polybags	Environmental		disposal of polybags			
	Poor record keeping of	Assessment	•	Employment and other opportunities	•	Confirmation with	
	primary supply workers			were given to local communities as much		communities	
	Poor record keeping of	4.04 Natural		as possible.			
	contract workers	Habitats	•	Proper records of workers are kept and			
				updated as appropriate			
	Unavailability and	4.36 Forests	•	Workers were required to wear suitable	•	Confirmation with	
	no/limited use of			Personal Protective Equipment (PPE) as		communities	
				appropriate.	•	Site observation	

ACTIVITY	RISKS	ОР		MITIGATION MEASURES	IN	IDICATOR/ MEANS OF	COMMENTS
		TRIGGERED				VERIFICATION	
	personal protective		•	Education and sensitization were done on			
	equipment			the need for and proper usage of PPEs			
	Limited awareness		•	Design and implementation of awareness	•	Confirmation with	
	creation programs on			creation programs to educate persons on		communities	
	health and safety			protecting workers' health and safety	•	On-site verification	
				including paying attention to chemical		with farmers	
				handling was done			
			•	Workers were required to wear suitable			
				Personal Protective Equipment (PPE) as			
				appropriate.			
	Delay in payment of		•	Ensured workers were paid on time	•	Records of payments	
	contract workers						
Trees on Farms	Disturbance of flora and	4.01	•	Environmentally sensitive sites and	•	Site observation	
	fauna	Environmental		unnecessary exposure or access to			
		Assessment		sensitive habitats were avoided			
			•	Planting was designed to include both			
		4.04 Natural		exotic and indigenous plants in the right			
		Habitats		proportions and positions			

ACTIVITY	RISKS	ОР		MITIGATION MEASURES	IN	DICATOR/ MEANS OF	COMMENTS
		TRIGGERED				VERIFICATION	
			•	Organic farming practices were			
		4.09 Pest		implemented and this helped minimize			
		Management		the use of inorganic fertilizers and			
				herbicides that are major contributors to			
		4.36 Forests		soil and surface water quality			
				deterioration			
			•	Labour-intensive approach using simple			
				farm tools like hoes and cutlasses was			
				employed.			
	Planting single tree		•	Planting was designed to include variety	•	Site observation	
	species			of both exotic and indigenous plants in	•	Records of seedlings	
	Planting/ keeping shade			the right proportions and positions		supplied	
	tree with undesirable		•	Planned and strategized the procurement			
	characteristics e.g.,			of desirable and diversified seedlings			
	Disease prone shade						
	trees, host of pest and						
	diseases, easily broken						
	branches etc.						

ACTIVITY	RISKS	ОР		MITIGATION MEASURES	IN	DICATOR/ MEANS OF	COMMENTS
		TRIGGERED				VERIFICATION	
	Planting inadvisable						
	shade tree species e.g.,						
	invasive species						
	Planting more trees than		•	Farms were mapped to determine farm			
	required leading to over-			sizes and site/area specific conditions to			
	shadowing of cocoa			avoid over supply of seedlings			
	farms.		•	Thinning out was done to adjust the			
				number of trees on the farms			
	Limited understanding		•	Education/ adequate trainings were	•	Training report	
	on shade tree			provided to farmers			
	management.						
	Destruction from		•	A grievance mechanism was established	•	FGRM	
	harvesting of timber			to ensure any complaints/comments		operationalized	
	resources on farm			regarding the Project is received and	•	Reports	
				responded to in a timely manner,			
				providing solutions and taking corrective			
				measures as appropriate			

ACTIVITY	RISKS	ОР		MITIGATION MEASURES	IN	DICATOR/ MEANS OF	COMMENTS
		TRIGGERED				VERIFICATION	
			•	Appropriate sanctions were applied on			
				offenders including fines and jail			
				sentences			
	Failure to register		•	Records of farmers are kept	•	Records of farmers	
	farmers						
	Limited awareness		•	Design and implementation of awareness	•	Training report	
	creation on health and			creation programs to educate persons on	•	On-site verification	
	safety including tools			protecting workers' health and safety		with farmers	
	and equipment handling			including paying attention to chemical and			
				equipment handling was done			
			•	Workers were required to wear suitable			
				Personal Protective Equipment (PPE) as			
				appropriate			
	Unavailability and		•	Workers were required to wear suitable	•	Records of PPE	
	no/limited use of			Personal Protective Equipment (PPE) as		supply	
	personal protective			appropriate.	•	Training report	
	equipment		•	Education and sensitization were done on			
				the need for and proper usage of PPEs			

ACTIVITY	RISKS	ОР		MITIGATION MEASURES	IN	IDICATOR/ MEANS OF	COMMENTS
		TRIGGERED				VERIFICATION	
Climate Smart Cocoa	Exposure of local folks	4.01	•	Workers were required to wear suitable	•	Records of PPE	
	(farmers) to chemicals	Environmental		Personal Protective Equipment (PPE) as		supply	
	during and after	Assessment		appropriate.	•	Training report	
	application of		•	Education and sensitization were done on			
	agrochemical on cocoa	4.04 Natural		the need for and proper usage of PPEs			
	farmers.	Habitats	•	The use of agrochemicals including			
				inorganic fertilizers, weedicides and			
		4.09 Pest		pesticides was reduced as much as			
		Management		possible. Where possible, mechanical			
				weed control was considered instead of			
		4.36 Forests		the use of weedicides.			
	Generation of fumes		•	Minimized burning of biomass as much as	•	Site observation	
	during cutting down of			possible	•	Records of PPEs	
	diseased or over-aged		•	Fire was used only in situations where this		provided	
	cocoa trees.			was effective and least environmentally			
				damaging			
			•	The use of agrochemicals including			
				inorganic fertilizers, weedicides and			

ACTIVITY	RISKS	ОР		MITIGATION MEASURES	INDICATOR/ MEANS OF	COMMENTS
		TRIGGERED			VERIFICATION	
				pesticides was reduced as much as		
				possible. Where possible, mechanical		
				weed control was considered instead of		
				the use of weedicides.		
	Impacts on flora and		•	Environmentally sensitive sites and	Site observation	
	fauna			unnecessary exposure or access to		
				sensitive habitats were avoided		
			•	Planting was designed to include both		
				exotic and indigenous plants in the right		
				proportions and positions		
			•	Organic farming practices (planting		
				nitrogen-fixing species, agroforestry		
				practices, composting, application of		
				organic fertilizers) were implemented and		
				this helped minimize the use of inorganic		
				fertilizers and herbicides that are major		
				contributors to soil and surface water		
				quality deterioration		

ACTIVITY	RISKS	ОР		MITIGATION MEASURES	INDICATOR/ MEANS OF	COMMENTS
		TRIGGERED			VERIFICATION	
			•	Labour-intensive approach using simple		
				farm tools like hoes and cutlasses was		
				employed.		
	Land clearing and		•	Organic farming practices (planting	Site observation	
	vegetation loss at rehab			nitrogen-fixing species, agroforestry		
	farms			practices, composting, application of		
				organic fertilizers) were implemented and		
				this helped minimize the use of inorganic		
				fertilizers and herbicides that are major		
				contributors to soil and surface water		
				quality deterioration		
			•	Labour-intensive approach using simple		
				farm tools like hoes and cutlasses was		
				employed.		
			•	Felled trees and cleared under- brushes		
				were chipped and formed into windrows		
				and allowed to decompose and/or used as		
				pegs for planting		

ACTIVITY	RISKS	ОР		MITIGATION MEASURES	IN	IDICATOR/ MEANS OF	COMMENTS
		TRIGGERED				VERIFICATION	
	Risks of accelerated		•	Sensitive sites with high erosion risk were	•	Site observation	
	erosion			identified and were not cultivated.			
				Vegetation of such areas was maintained			
				to help control erosion as well as to			
				ensure soil stability			
			•	Implementation of standard erosion and			
				sediment control best management			
				practices			
	Risks of pollution /		•	The use of agrochemicals including	•	Site observation	
	contamination of water			inorganic fertilizers, weedicides and	•	Training report	
	bodies with herbicides,			pesticides was reduced as much as			
	pesticides, insecticides,			possible. Where possible, mechanical			
	weedicides, ash, dust)			weed control was considered instead of			
				the use of weedicides.			
			•	Promotion of buffer zones along the local			
				streams to ensure their integrity and			
				protection of other aquatic life forms.			
				The buffer reserves serve as natural filters			

ACTIVITY	RISKS	ОР		MITIGATION MEASURES	INDICATOR/ MEANS OF	COMMENTS
		TRIGGERED			VERIFICATION	
				for surface runoff from the planting areas.		
				The reserves also play a major role in		
				protecting the banks of the waterways		
				from channel erosion.		
			•	Farmers trained and provided with tools		
				to create buffer of no-spray zones in		
				farms with close proximity to water		
				body(s)		
			•	Farmers whose farms located along water		
				bodies were provided with technical		
				assistance to leave a vegetation cover as a		
				buffer zone along the water bodies.		
			•	Implementation of standard erosion and		
				sediment control best management		
				practices		
			•	Organic farming practices (planting		
				nitrogen-fixing species, agroforestry		
				practices, composting, application of		

ACTIVITY	RISKS	ОР		MITIGATION MEASURES	IN	DICATOR/ MEANS OF	COMMENTS
		TRIGGERED				VERIFICATION	
				organic fertilizers) were implemented and			
				this helped minimize the use of inorganic			
				fertilizers and herbicides that are major			
				contributors to soil and surface water			
				quality deterioration			
	Risks involved with the		•	A grievance mechanism was established	•	FGRM	
	harvesting of timber			to ensure any complaints / comments		operationalized	
	resources			regarding the Project is received and			
				responded to in a timely manner,			
				providing solutions and taking corrective			
				measures as appropriate			
			•	Appropriate sanctions were applied on			
				offenders including fines and jail			
				sentences			
	Cultivating cocoa		•	Farmers trained and provided with tools	•	Training report	
	without adherence to			to create buffer of no-spray zones in	•	Site observation	
	the buffer zone policy			farms in close proximity to water body(s)			

ACTIVITY	RISKS	ОР		MITIGATION MEASURES	IN	DICATOR/ MEANS OF	COMMENTS
		TRIGGERED				VERIFICATION	
			•	Farmers whose farms are located along			
				water bodies were provided with			
				technical assistance to leave a vegetation			
				cover as a buffer zone along the water			
				bodies.			
			•	Technical officers and farm inspectors			
				sampled and visited farms to check			
				compliance			
	Increase in pests and		•	Producers (farmers) trained on pruning	•	Site observation	
	disease due to too much			techniques to reduce unnecessary shade	•	Training report	
	shade and undesirable		•	Producers (farmers) trained to control			
	shade trees			pest using the Integrated Pest			
				Management (IPM) techniques to use			
				only approved crop protection products			
				for all other crops fields.			
	Involve the use of		•	Raised awareness on the list of approved	•	Confirmation with	
	unapproved/ not			agro-inputs and the list shared/pasted at		communities	
	recommended			vantage points for public viewing			

ACTIVITY	RISKS	ОР		MITIGATION MEASURES	IN	DICATOR/ MEANS OF	COMMENTS
		TRIGGERED				VERIFICATION	
	agrochemicals				•	List of approved and	
	(weedicides, pesticides,					unapproved	
	insecticides etc.)					agrochemicals	
						shared	
	Over-use of agro-inputs		•	The use of agrochemicals including	•	Training report	
	such as fertilizers and			inorganic fertilizers, weedicides and	•	List of approved and	
	agro-chemicals.			pesticides was reduced as much as		unapproved	
				possible. Where possible, mechanical		agrochemicals	
				weed control was considered instead of		shared	
				the use of weedicides.			
			•	Education and sensitization were done on			
				the proper use and dosage of agro-inputs			
	Use of fire during land		•	Fire was used only in situations where this	•	Site observation	
	preparation			was effective and least environmentally	•	Records of PPEs	
				damaging		provided	
			•	Workers were required to wear suitable			
				Personal Protective Equipment (PPE) as			
				appropriate.			

ACTIVITY	RISKS	ОР		MITIGATION MEASURES	IN	IDICATOR/ MEANS OF	COMMENTS
		TRIGGERED				VERIFICATION	
	Limited and/or untimely		•	Seedlings were supplied on time to meet	•	Records of seedlings	
	supply of cocoa			onset of reliable rainfall		supply	
	seedlings		•	Seedlings were sourced within close			
				proximity/catchment area			
	Establishing new farms		•	Admitted farmers that expanded beyond	•	Engagement/training	
	cocoa farms within			allowed limits were made to return to the		Reports	
	forest reserves.			permitted areas only	•	Records of admitted	
			•	District Assembly by-laws used to support		farms	
				the conservation of dedicated forests and	•	DA by-laws	
				to sanction encroachment			
			•	Farmers trained and encouraged to			
				involve in alternative livelihood programs			
				to prevent the risk of expansion in to			
				protected areas.			
	Generation of hazardous		•	Mass sprayers who spray agro-chemicals	•	Training report	
	waste such as			for farmers have been cautioned and			
	arboricides, herbicides,						

ACTIVITY	RISKS	ОР		MITIGATION MEASURES	IN	IDICATOR/ MEANS OF	COMMENTS
		TRIGGERED				VERIFICATION	
	weedicides, and			educated on proper disposal of chemical	•	Awareness creation	
	pesticides.			containers after use		materials displayed	
	Risks with transportation		•	Famers have been encouraged to report	•	List of approved and	
	of hazardous chemicals			hazardous activities of neighbors to		unapproved	
	(arboricides, herbicides,			through the FGRM for correction remedy		agrochemicals	
	weedicides, and		•	Training on safe chemical application was		shared	
	pesticides)			given	•	FGRM	
	Improper disposal of		•	Trained spraying gangs (farmer) on how to		operationalized	
	hazardous waste			wear PPEs and the essence of PPEs.			
	Poor storage of						
	hazardous chemicals						
	Recycle of hazardous						
	chemicals						
	Improper or poor				•	Records of workers	
	records keeping of direct						
	workers						

ACTIVITY	RISKS	ОР		MITIGATION MEASURES	IN	IDICATOR/ MEANS OF	COMMENTS
		TRIGGERED				VERIFICATION	
	Improper or poor		•	Employment and other opportunities			
	records keeping of			were given to local communities as much			
	contracted workers			as possible.			
	Improper or poor		•	Proper records of workers are kept and			
	records of primary			updated as appropriate			
	supply workers						
	Potentially could cause		•	A grievance mechanism was established	•	FGRM	
	or aggravate land-use			to ensure any complaints/comments		operationalized	
	conflicts			regarding the Project is received and	•	Forest Management	
				responded to in a timely manner,		plan	
				providing solutions and taking corrective	•	Engagement/training	
				measures as appropriate		Reports	
			•	Stakeholder consultations done to identify	•	Records of admitted	
				best practices and guide implementation		farms	
				in partnership with traditional authorities	•	DA by-laws	
			•	Forest Management plan prepared for all			
				sites to also reflect community			
				expectations			

ACTIVITY	RISKS	ОР		MITIGATION MEASURES	IN	DICATOR/ MEANS OF	COMMENTS
		TRIGGERED				VERIFICATION	
			•	Admitted farmers that expanded beyond			
				allowed limits were made to return to the			
				permitted areas only			
			•	District Assembly by-laws used to support			
				the conservation of dedicated forests and			
				to sanction encroachment			
	Unavailability and		•	Workers were required to wear suitable	•	Confirmation with	
	no/limited use of			Personal Protective Equipment (PPE) as		workers	
	personal protective			appropriate.			
	equipment		•	Sensitization was done on the need for			
				and proper usage of PPEs			
	Limited awareness		•	Design and implementation of awareness	•	Training report	
	creation of programs on			creation programs to educate persons on	•	On-site verification	
	health and safety			protecting workers' health and safety		with farmers	
	including chemical			including paying attention to chemical			
	handling			handling was done			

ACTIVITY	RISKS	ОР		MITIGATION MEASURES	IN	IDICATOR/ MEANS OF	COMMENTS
		TRIGGERED				VERIFICATION	
			•	Workers were required to wear suitable			
				Personal Protective Equipment (PPE) as			
				appropriate			
Additional livelihoods	Generation of smoke	4.01	•	Most biomass generated was used as	•	Site observation	
Activities/Interventions	from burning of biomass	Environmental		firewood and also as pegs	•	Records of PPEs	
	(debris and logs) during	Assessment	•	Minimized burning of biomass as much as		provided	
	land preparation for			possible	•	FGRM	
	vegetable farming	4.04 Habitats	•	Workers were required to wear suitable		operationalized	
				Personal Protective Equipment (PPE) as			
		4.09 Pest		appropriate			
		Management	•	A grievance mechanism was established			
				to ensure any complaints/comments			
		4.36 Forests		regarding the Project is received and			
				responded to in a timely manner,			
				providing solutions and taking corrective			
				measures as appropriate			
	Exposure of workers /		•	Minimized burning of biomass as much as	•	Site observation	
	communities to smoke			possible	•	Records of PPEs	

ACTIVITY	RISKS	ОР		MITIGATION MEASURES	IN	DICATOR/ MEANS OF	COMMENTS
		TRIGGERED				VERIFICATION	
	generated during land		•	Fire was used only in situations where this	•	FGRM	
	preparation for			was effective and least environmentally		operationalized	
	vegetable farming			damaging			
			•	Workers were required to wear suitable			
				Personal Protective Equipment (PPE) as			
				appropriate			
			•	A grievance mechanism was established			
				to ensure any complaints/comments			
				regarding the Project is received and			
				responded to in a timely manner,			
				providing solutions and taking corrective			
				measures as appropriate			
	Risks of		•	The use of agrochemicals including	•	Site observation	
	pollute/contaminate			inorganic fertilizers, weedicides and	•	Training report	
	water bodies (herbicides,			pesticides was reduced as much as			
	pesticides, insecticides,			possible. Where possible, mechanical			
	weedicides, ash etc.)			weed control was considered instead of			
				the use of weedicides.			

ACTIVITY	RISKS	ОР		MITIGATION MEASURES	INDICATOR/ MEANS OF	COMMENTS
		TRIGGERED			VERIFICATION	
			•	Promotion of buffer zones along the local		
				streams to ensure their integrity and		
				protection of other aquatic life forms.		
				The buffer reserves serve as natural filters		
				for surface runoff from the planting areas.		
				The reserves also play a major role in		
				protecting the banks of the waterways		
				from channel erosion.		
			•	Farmers trained and provided with tools		
				to create buffer of no-spray zones in		
				farms with close proximity to water		
				body(s)		
			•	Farmers whose farms located along water		
				bodies were provided with technical		
				assistance to leave a vegetation cover as a		
				buffer zone along the water bodies.		

ACTIVITY	RISKS	ОР		MITIGATION MEASURES	INDICATOR/ MEANS OF	COMMENTS
		TRIGGERED			VERIFICATION	
			•	Implementation of standard erosion and		
				sediment control best management		
				practices		
			•	Organic farming practices (planting		
				nitrogen-fixing species, agroforestry		
				practices, composting, application of		
				organic fertilizers) were implemented and		
				this helped minimize the use of inorganic		
				fertilizers and herbicides that are major		
				contributors to soil and surface water		
				quality deterioration		
	Potential Risks of		•	Promotion of buffer zones along the local	Site observation	
	locating activities within			streams to ensure their integrity and	Training report	
	buffer zones or water			protection of other aquatic life forms. The		
	bodies			buffer reserves serve as natural filters for		
				surface runoff from the planting areas.		
				The reserves also play a major role in		

ACTIVITY	RISKS	ОР		MITIGATION MEASURES	IN	DICATOR/ MEANS OF	COMMENTS
		TRIGGERED				VERIFICATION	
				protecting the banks of the waterways			
				from channel erosion.			
			•	Farmers trained to create buffer of no-			
				spray zones in farms in close proximity to			
				water body(s)			
			•	Farmers whose farms located along water			
				bodies were provided with technical			
				assistance to leave a vegetation cover as a			
				buffer zone along the water bodies.			
			•	Technical officers and farm inspectors			
				sampled and visited farms to check			
				compliance			
	Use of fire during land		•	Fire was used only in situations where this	•	Site observation	
	preparation			was effective and least environmentally	•	Records of PPEs	
				damaging		provided	
			•	Most biomass generated was used as	•	Training report	
				firewood and also as pegs	•	FGRM	
						operationalized	

ACTIVITY	RISKS	ОР		MITIGATION MEASURES	IN	DICATOR/ MEANS OF	COMMENTS
		TRIGGERED				VERIFICATION	
			•	Minimized burning of biomass as much as			
				possible			
			•	Workers were required to wear suitable			
				Personal Protective Equipment (PPE) as			
				appropriate			
			•	A grievance mechanism was established			
				to ensure any complaints/comments			
				regarding the Project is received and			
				responded to in a timely manner,			
				providing solutions and taking corrective			
				measures as appropriate			
	Over-use of agro-inputs		•	The use of agrochemicals including	•	Training report	
	such fertilizers and agro-			inorganic fertilizers, weedicides and	•	List of approved and	
	chemicals			pesticides was reduced as much as		unapproved	
				possible. Where possible, mechanical		agrochemicals	
				weed control was considered instead of		shared	
				the use of weedicides.			

ACTIVITY	RISKS	ОР		MITIGATION MEASURES	IN	IDICATOR/ MEANS OF	COMMENTS
		TRIGGERED				VERIFICATION	
			•	Education and sensitization were done on			
				the proper use and dosage of agro-inputs			
	Limited and/or untimely		•	Seedlings were supplied on time to meet	•	Records of seedlings	
	supply of cocoa			onset of reliable rainfall		supply	
	seedlings		•	Seedlings were sourced within close			
				proximity/catchment area			
	Lead to the		•	Mass sprayers who spray agro chemicals	•	Training report	
	transportation of			for farmers have been cautioned and	•	Awareness creation	
	hazardous chemicals			educated on proper disposal of chemical		materials displayed	
	(herbicides, weedicides,			containers after use	•	List of approved and	
	and pesticides)		•	Famers have been encouraged to report		unapproved	
	Generation of hazardous			hazardous activities of neighbours to		agrochemicals	
	waste such as herbicides,			through the FGRM for correction remedy		shared	
	weedicides, and		•	Training on safe chemical application was	•	FGRM	
	pesticides.			given		operationalized	
	Improper disposal of						
	hazardous waste						

ACTIVITY	RISKS	ОР		MITIGATION MEASURES	IN	DICATOR/ MEANS OF	COMMENTS
		TRIGGERED				VERIFICATION	
	Improper storage of		•	Trained farmers on how to wear PPEs and			
	hazardous waste			the essence of PPEs.			
	Improper or poor		•	Employment and other opportunities	•	Records of workers	
	records keeping of			were given to local communities as much			
	workers			as possible.			
			•	Proper records of workers are kept and			
				updated as appropriate			
	Potential aggravation of		•	A grievance mechanism was established	•	FGRM	
	land-use conflicts			to ensure any complaints/ comments		operationalized	
				regarding the Project is received and	•	Forest Management	
				responded to in a timely manner,		plan	
				providing solutions and taking corrective	•	Engagement/training	
				measures as appropriate		Reports	
			•	Stakeholder consultations done to identify	•	Records of admitted	
				best practices and guide implementation		farms	
				in partnership with traditional authorities	•	DA by-laws	

ACTIVITY	RISKS	ОР		MITIGATION MEASURES	INDICATOR/ MEANS OF	COMMENTS
		TRIGGERED			VERIFICATION	
			•	Forest Management plan was prepared		
				for all sites to also reflect community		
				expectations		
			•	District Assembly byelaws used to support		
				the conservation of dedicated forests and		
				to sanction encroachment		
			•	Admitted farmers that expanded beyond		
				allowed limits and were made to return to		
				the permitted areas only		
	Low percentage of		•	Employment and other opportunities	Records of farmers	
	women in livelihood			were given to local communities as much		
	improvement activities			as possible.		
	Prioritization of a few		•	Equal opportunity was given to all abled		
	demographic in terms of			bodied persons who wanted to participate		
	labour					
	Unfair selection of					
	beneficiaries					

ACTIVITY	RISKS	OP		MITIGATION MEASURES	INDICATOR/ MEANS OF	COMMENTS
		TRIGGERED			VERIFICATION	
	Limited awareness		•	Design and implementation of awareness		
	creation of programs on			creation programs to educate persons on	On-site verification	
	health and safety issues			protecting workers' health and safety	with farmers	
				including paying attention to chemical and		
				equipment handling was done		
			•	Workers were required to wear suitable		
				Personal Protective Equipment (PPE) as		
				appropriate		

NB: With regards to Personal Protective Equipment (PPE), stakeholders are entreated to protect themselves as much as possible even in the absence of industrial grade PPE. That is, clothing that covers every inch of the body like PPE would (long sleeved shirts, jeans, boots/footwear, mask).

### 7.0 OPERATIONALISATION OF FEEDBACK AND GRIEVANCE REDRESS MECHANISM (FGRM)

Feedback and Grievance Redress Mechanism (FGRM) is generally designed to be the "first line" of receipt and response to stakeholder feedback and/or concerns from implementation of GCFRP activities. This mechanism provides an enabling environment and structures for stakeholders to provide feedback and also access support for conflict resolution resulting from the program activities. Not all complaints/ conflicts are handled through the FGRM. Complaints of acts of criminal nature or grievances that allege corruption, coercion, or major and systematic violations of rights and/or policies are normally referred to organizational accountability mechanisms or administrative or judicial bodies for formal investigation, rather than to FGRMs for collaborative problem solving.

Broadly, the FGRM is operationalized in four steps. Parties seeking to have any REDD+ dispute resolved would file their complaint with the Safeguards Focal Person (SFP) at the district office (FSD) including the offices of the MMDAs within the ER program area where it will be received and processed before it is communicated through the Regional Safeguards Focal Person to the National FGRM coordinator to ensure transparency and the effective exercise of oversight responsibility.

- 1. If the parties are unable or unwilling to resolve their dispute through negotiation, fact-finding or inquiry a mediator chosen with the consent of both parties would be assigned to assist the Parties to reach a settlement.
- 2. Where the mediation is successful, the terms of the settlement shall be recorded in writing, signed by the mediator and the parties to the dispute and lodged at the FGRM registry. The terms of the settlement will be binding on all parties.
- 3. If the mediation is unsuccessful, the Parties will be required to submit their dispute for compulsory arbitration, by a panel of 5 arbitrators, selected from a national roster of experts.
- 4. The awards of the arbitration panel will be binding on the Parties and can only be appealed to the Court of Appeal. All questions of law would be referred to the High Court.

Support is provided by private sector, NGOs/CSOs, and other stakeholders necessary for helping local actors submit their grievances.

NRS has made provisions for FGRM hotlines and stakeholders have been made aware of this through sensitization and awareness creation. While activities are being implemented within the Asunafo - Asutifi HIA, there have been a few reports on grievances and feedback has been received.

Some documented activities under the FGRM are presented in annex 2.

### 8.0 INSTITUTIONAL STRENGTHENING AND CAPACITY BUILDING

Capacity building is viewed as more than training. It is human resource development and includes the process of equipping individuals with the understanding, skills and access to information, knowledge for successful implementation of the proposed projects. It also involves organizational development, the elaboration of relevant management structures, processes and procedures, not only within organizations but also the management of relationships between the different organizations and sectors (public, private and community).

In every engagement with stakeholders, the opportunity is taken to continuously build their capacities and provide updates on activities within the HIA and GCFRP as a whole.

Table 13: List of some Institutional strengthening and capacity building events

S/N	Institution	Topics	
1	National REDD+	1.	Training on safeguards for REDD+ Regional and District
	Secretariat		focal persons
		2.	REDD+ Safeguards Training- Goaso Forest District
		3.	Engagement of community members and other
			stakeholders on REDD+ safeguards
		4.	Training on SIS and FGRM for REDD+ regional and district
			safeguards focal persons
		5.	REDD+ safeguards landscape monitoring and training
2	Wildlife	1.	Engagement of communities on livelihood improvements
	Division	2.	Sensitization and education of communities on
			environmental protection
3	Forest Services	1.	Engagement of fringe communities on fire management
	Division	2.	Engagement of fringe communities on shade tree
			management
		3.	Engagement of communities on conflict resolution
4	Ghana Cocoa	1.	Training of farmers on safe chemical application
	Board	2.	Training of farmers on compost preparation and compost
			application
		3.	Training of farmers on buffer zone protection

Training of farmers on good agronomical practices
 Training of farmers on wildlife protection and conservation
 Training of farmers on proper disposal and storage of chemical waste.
 Engagement of farmers on shade tree management
 Training of farmers on additional livelihoods
 Training of farmers on financial management and records keepings.

#### 9.0 RECOMMENDATIONS AND NEXT STEPS

The proponents of GCFRP as well as implementing partners (from government, private sector and CSOs/NGOs) have exhibited strong dedication to sound environmental and social safeguards measures in the implementation of interventions/activities under GCFRP by demonstrating robust compliance to both national and the World Bank safeguards policies. By involving communities in methods that provide them with environmental and financial benefits, the programme has a strong potential to increase carbon stocks (achieve emissions reductions) in the High Forest Zones by reducing deforestation and forest degradation. Certain negative environmental and social effects (soils, water supplies, biodiversity, and some socioeconomic issues) that result from GCFRP implementation have been identified and mitigated against thereby maximizing the reputational, economic and social benefits of the programme

The recommended mitigation measures are sufficient to protect the environment and promote social growth.

Some recommendations to further enhance programme implementation were drawn based on monitoring of the safeguards implementation:

- There is a need to strengthen partnership and coordination with key stakeholders at the HIA level
- Regular and timely monitoring of activities/interventions undertaken by partners is encouraged
- Continuous stakeholder engagement with project proponents on safeguards implementation is recommended

### **ANNEXES**

Annex 1: Lists of stakeholders engaged/trained

# Training on safeguards for REDD+ Regional and District Focal Persons

Lucy Amoh	ARM	Sunyani	277019009	lucyamohntim@live.co.uk
Ntim				
Oliver	Park	Sunyani	200579502	chelwra@yahoo.com
Chelewura	Manager			
Gideon Yaw	ADM	Kintampo	244138788	ozihuuza@yahoo.com
Willie				
Emmanuel	ADM	Dormaa	208277175	nana04gh@yahoo.com
Owusu				
Adofo Ernest	ADM	Goaso	244819978	dofoernestation@yahoo.com
Abraham Essel	ADM	Atebubu	548572171	abrahamessel@gmail.com

# Participants list for REDD+ Safeguards Training and consultation- Goaso Forest Districts

Name	Community	Contact
Evans Anane	E.T. Ventures	542081434
John Herman Antwi	Kataban Timbers	243336952
Thomas Antwi	Assembly Ltd	249646928
Thomas Antwi no. 2	Assembly Ltd	547613268
Augustine Peprah	Asunafo North MA	202368407
Andrews Akafo	Asunafo North MA	502006256
Francis Awuku Ofori	SPD- Cocobod	243634269
E. O. Aduamah	MOFA	208511357
Hon. Theo		
Daniel Amponsah G.	1/C CREMA	248209861
Ebenezer Larbi	Div. Police HQ	241506128
Emmanuel Davidson	Municipal fire -OPTS	549262499
Gertrude Tetteh	FC-CCU	247714079
Rhoda Donkor	FC-CCU	542546427
Raymond K. Sakyi	FC-CCU	201424410

Name	Community	Contact
Samuel Dotse	HATOF	506679055
Agnes Bananzi	Asutifi North Dist. DPO	243475496
Eric Gyamfi	UNDP-Goaso	247436524
Peter Kofi Beyeseh	Forestry	244686552
Charity Darko	FSD	244646692
Alex Oduro Kwarteng	FSD	244778967
Sylvester Agyemang Prempeh	FSD	504841799
Evelyn A. Konadu	FSD	244966062
Faustina Asante- Boateng	FSD	244025212
Francis Sarfo	FSD	241207451
Emmanuel Boateng	Asutifi South Planning off.	206644289
Paul Osei	Parks * Gardens	244247124
Sylvia Amoah	FSD	240581660
Grace Gyabaah	FSD	244990296
Ernest Adofo	FSD	244819978
Joseph Abilla	FSD	243224731
Lucy Amoah Ntim	FSD, Sunyani	277019009
Gertrude Bempong	FSD Goaso	244960990
Ntiamoah Micheal	FSD Goaso	208217705
Albert Awuah	FSD Goaso	246277977
Solomon Tengey	FSD Goaso	244748377
Loverth Kusi Nuaku	FSD - Goaso	243755500
John Atta	CHED - Goaso	207333464
Ameah Jocab	Kukuom	243378287
Adomdar Kwadwo	Ayonso	545253911
Opoku Gabriel	Goaso - FSD	241047611
Kwabena Sarpong	Goaso - FSD	249757127
Paul Boateng	Bediako - Chief	542817261
Amuzu Daniel	Goaso	249761976
Kofi Nsia K'dua	Goamu - K'dua	

Name	Community	Contact
Nana Kwasi Appiah	Chief - Nkensere	544349892
Nana Owusu Stephen	Nkobeahene - Nkensere	245747212
Nana Oduro Mensah	Nkyidomhene - Nkensere	559977626
Toffic Agyei	Nkensere C'ttee Chairman	20306698
Owusu Abraham	Nkensere	243715029
Agartha Afriyie	Bediako - Ass member	242909068
Nana Gyamena	Abuasuapanin - Bediako	27699788
Teye Daniel	CREMA SEC - Bediako	274684587
Ababio Yeboah Emmanuel	Ayomso -Assemblyman	249131930
Yakubu B. B. Adams	Assemblymen Gambia 2	54155108
Kwaku Bonsu	Community Member Gambia 2	551978266
Nana Karim Saaina	Comm. Chairman Gambia 1	542846797
Hon. Kwabena Dausa	Assemblyman Akrodie	545873919
Hon. Issahaku Iddrisu	Assemblyman Mim	242883912
Hon. Thomas Obeng Twumasi	Assemblyman Goaso	243988872
Gabriel Baafi	Comm. Ch. Mim	243858349
Nana Kofi Karikari	Chief Gambia 1	222467783
Nana Bofuo Baah	Gyasehene - Kasapin	241299985
Hon. Benard Nti	Ass. Man -Biaso	236051937
Thompson Addo	C'ottee Chairman-Biaso	-
Nana Osei Kwabena	Dwatoahene- Asumura	209391290
Kofi Awuah Brobbey	Kenyasi No.1 T/C	244521061
Nna Adututu Forkuo	Dominase-Kyidohene	547730493
Nana Agyapong	Dominase-Kontihene	242688771
Nana Awuah Asibru	Akrodie-Akomhene	242849593
Nana Poku Kumah	Akrodie- Atipemhene	273439883
Nana kwame Opoku	Gambia NO.2 Hene	243711738
Nana Yaw Bofah	Mim - Nkobeahene	242254079
Nana Boakye Dankwah	Fawohoyeden-Chief	244149616
Nana Opoku Acheamfoh	Fawohoyeden- Nkobeahene	206303517

Name	Community	Contact
Nana Kofi Yeboah	Kenyasi I - Omanhene Kyeame	242135273
Nana Wireko Ampem	Kukuom -Kontihene	246909197
Nana Yaw Agyei	Kukuom-Mawerehene	243969877
Hon. Theophilus K. Adu	Assemblyman -Kensare	556930679
Antwi Mustapha	Akrodie	556646429
Kwasi Bio	Ayomso-comm.member	243722117
Raymond Kofi Sakyi	CCU-FC	201424410
Gertrude Tetteh	CCU-FC	247714079
Rhoda Donkor	CCU-FC	542546427
Enerst Adofo	F.S.D	244819978
Sylvester	F.S.D	504841799
Else Lossou	F.S.D	265331951
Lucy Amoh Ntim	F.S.D	277019009
Nana Kwabena Sarpong	Goaso -Omanhene rep	245772411
Samuel Dotse	HATOF	506679055
Sylvia Amoah	FSD	240581660
Kwame Asirifi	Asumura	508707739
Samuel Owusu	Asumura	209603422
Benard A. Otchere	FSD	248985455
Mashud Ibn Salam	FSD	505005003
Rashida Babie	FSD	546553615
Awarf K. Douglas	FSD	249462447
Solomon Tengey	FSD	244748377
Amankwah Jemima	FSD	242664475
Kofi Asiamah	Kenyasi	248993978

### **Annex 2: Some recorded FGRM**

The Feedback and Grievance Redress Mechanism was found to be operationalized at the institutional level. A number of cases of feed/grievance had been reported. In all cases responsible institutions had taken steps and had resolved those cases. The table below highlights on cases reported and the processes used in resolving them.

Table 14: FGRM recorded

	Number of Feed / Grievance received	Nature of feedback/Grievance	Status
FSD		Access to fertile land within degraded forest reserves to undertake MTS where they are able to produce enough crops for sale	N/A
Cocobod		Access to free and improved cocoa and tree seedlings reduce the stress of having to purchase them by farmers	N/A
COCOBOD		,	Resolved through dialogue

# Annex 3 – Forest reserves condition scores and biodiversity assessment

Table 15: Description of Forest Condition score

Score	Designation	Description
1	Excellent	Few signs (<2%) human disturbance, with good canopy and virgin or late secondary forest throughout
2	Good	Less than 10% heavily disturbed. Logging damage restricted or light and well dispersed. Fire damage none or peripheral
3	Slightly degraded	Obviously disturbed or degraded and usually patchy, but with good forest predominant; maximum 25% with serious scars and poor regeneration; maximum 50% slightly disturbed, with broken upper canopy
4	Mostly degraded	Obviously disturbed and patchy, with poor quality forest predominant; 25-50% with serious scars; maximum 75% disrupted canopy or forest slightly burned throughout
5	Very poor	Forest with coherent canopy < 25% or more with half the forest with serious scars and poor regeneration; or almost all heavily burned with conspicuous pioneer species throughout
6	No significant forest left	Almost all deforested with savanna, plantation, or farm; <2% good forest; or 2-5% very disturbed forest remaining; or 5-10% left in extremely poor condition

Table 16: Star rating system for plant species in Ghana

Star Rating	Description
Black	Highly significant in context of global biodiversity; rare globally and not widespread in Ghana
Gold	Significant in context of global biodiversity; fairly rare globally/nationally
Blue	Mainly of national biodiversity interest, e.g., globally widespread, nationally rare; or globally rare but of no concern in Ghana due to commonness
Scarlet	Common and widespread commercial species with potential seriously threatened by overexploitation
Red	Common and widespread commercial species; under significant pressure from exploitation
Pink	Common and widespread commercial species; not currently under significant pressure from overexploitation
Green	Species common and widespread in tropical Africa; no conservation concern
Others	Unknown, or non-forest species

Table 17: Ten most important tree species identified in forest ecosystems

Species	Frequency
Celtis mildbraedii	182
Broussonetia papyrifera	107
Triplochiton scleroxylon	106

Nesogordonia papaverifera	77
Ricinodendron heudelotii	69
Calpocalyx brevibracteatus	64
Hymenostegia afzelii	64
Diospyros canaliculata	53
Sterculia rhinopetala	47
Discoglypremna caloneura	40

Table 18: Ten most important tree species identified on cocoa farms

Species	Frequency
Morinda lucida	77
Persea americana	57
Citrus sinensis	31
Carica papaya	20
Terminalia superba	18
Milicia regia	16
Antiaris toxicaria	15
Ficus exasperata	15
Ficus vogeliana	12
Holarrhena floribunda	12

Table 19: Red and Scarlet star rating of plant species recorded in the forests

Species	Star Rating	
Chidlowia sanguinea	Blue	
Breviea leptosperma	Blue	
Xylia evansii	Blue	
Afzelia bella	Red	
Amphimas pterocarpoides	Red	
Anopyxis klaineana	Red	
Antrocaryon micraster	Red	
Canarium schweinfurthii	Red	
Ceiba pentandra	Red	
Celtis zenkeri	Red	
Daniellia ogea	Red	
Distemonanthus benthamianus	Red	
Guarea cedrata	Red	
Lovoa trichilioides	Red	
Mansonia altissima	Red	
Piptadeniastrum africanum	Red	
Pycnanthus angolensis	Red	
Terminalia superba	Red	
Albizia ferruginea	Scarlet	
Antiaris toxicaria	Scarlet	
Entandrophragma angolense	Scarlet	

Entandrophragma candollei	Scarlet
Entandrophragma cylindricum	Scarlet
Entandrophragma utile	Scarlet
Guibourtia ehie	Scarlet
Khaya grandifoliola	Scarlet
Khaya ivorensis	Scarlet
Milicia excelsa	Scarlet
Milicia regia	Scarlet
Nauclea diderrichii	Scarlet
Pouteria altissima	Scarlet
Pterygota macrocarpa	Scarlet
Tieghemella heckelii	Scarlet
Triplochiton scleroxylon	Scarlet

Table 20: Red and Scarlet star rating of plant species recorded in cocoa farms

Species	Star rating
Pycnanthus angolensis	Red
Albizia ferruginea	Scarlet
Antiaris toxicaria	Scarlet
Entandrophragma angolense	Scarlet
Khaya grandifoliola	Scarlet
Milicia excelsa	Scarlet
Milicia regia	Scarlet
Milicia regia	Scarlet
Pouteria aningeri	Scarlet
Pterygota macrocarpa	Scarlet
Triplochiton scleroxylon	Scarlet

Table 21: Red and Scarlet star rating of plant species recorded in the cropland

Species	Star rating	
Afzelia bella	Red	
Amphimas ptrecapioides	Red	
Ceiba pentandra	Red	
Celtis zenkeri	Red	
Daniellia ogea	Red	
Distemonanthus benthamianus	Red	
Pouteria altissima	Red	
Pycnanthus angolensis	Red	
Terminalia ivorensis	Red	
Terminalia superba	Red	
Albizia ferruginea	Scarlet	
Antiaris toxicaria	Scarlet	
Entandrophragma angolense	Scarlet	
Entandrophragma candollei	Scarlet	

Milicia excelsa	Scarlet
Milicia regia	Scarlet
Pterygota macrocarpa	Scarlet
Triplochiton scleroxylon	Scarlet

Table 22: Plant Species of Global Conservation significance recorded in the Asunafo-Asutifi HIA

Species	IUCN Red List Category
Tieghemella heckelii	Endangered
Albizia ferruginea	Vulnerable
Anopyxis klaineana	Vulnerable
Antrocaryon micraster	Vulnerable
Bombax brevicuspe	Vulnerable
Entandrophragma angolense	Vulnerable
Entandrophragma candollei	Vulnerable
Entandrophragma cylindricum	Vulnerable
Entandrophragma utile	Vulnerable
Guarea thompsonii	Vulnerable
Khaya grandifoliola	Vulnerable
Khaya ivorensis	Vulnerable
Nauclea diderrichii	Vulnerable
Milicia regia	Vulnerable
Nesogordonia papaverifera	Vulnerable
Pterygota macrocarpa	Vulnerable
Sterculia oblonga	Vulnerable
Terminalia ivorensis	Vulnerable
Vitex ferruginea	Vulnerable
Breviea leptosperma	Near Threatened
Chrysophyllum albidum	Near Threatened
Lannea welwitschii	Near Threatened
Milicia excelsa	Near Threatened
Pouteria altissima	Near Threatened

Table 23: Mammal Species of global and national conservation concern and forest reserve sites of their recorded presence in the HIA

Species		Threat	National	Sites
		status		
Pan troglodytes	Chimpanzee	CR	Schedule I	Subim, Bonsambepo
verus				
Loxodonta africana	Forest Elephant	VU	Schedule I	Asukese
cyclotis				

Colobus vellerosus	White-thighed Colobus	CR	Schedule I	Bonsambepo,
Procolobus verus	Olive Colobus	VU	Schedule I	Bonkoni
Cercopithecus lowei	Lowe's monkey	VU	Schedule II	Asukese, Bonkoni, Ayum, Subim, Bonsambepo
Anomalurus pelii	Pel's Flying Squirrel	DD	Schedule II	Asukese, Bia-Tano, Ayum, Bonkoni, Bonsambepo
Syncerus caffer nanus	Forest Buffalo	NT	Schedule II	Bonkoni, Bia-Tano, Subim
Tragelaphus eurycerus	Bongo	NT	Schedule I	Bonsambepo, Bonkoni
Cephalophus silvicultor	Yellow-backed duiker	NT	Schedule I	Ayum
Cephalophus dorsalis	Bay Duiker	NT	Schedule II	Asukese, Ayum, Bia- Tano, Bonkoni, Bonsambepo
Protoxerus aubinnii	Slender-tailed squirrel	NT	Schedule III	Bia Tano
Phataginus tricuspis	White-Bellied / Tree Pangolin	EN	Schedule I	Asukese, Bonkoni, Ayum, Bia Tano
Phataginus tetradactyla	Black-bellied / Long-Tailed Pangolin	VU	Schedule I	Asukese, Bia Tano
Civettictis civetta	African Civet		Schedule I	
Genetta pardina	Forest Genet		Schedule I	
Mellivora capensis	Honey Badger		Schedule I	
Nandinia binotata	Two-Spotted Palm Civet		Schedule I	
Perodicticus potto	Bossman's Potto		Schedule I	
Galagoides demidovii	Galago demidoff		Schedule I	
Epixerus ebii	Palm Squirrel		Schedule I	

Table 24: Avifauna Species of global conservation concern recorded across some of the reserves in the HIA

Species		Threat	Sites
		status	
Necrosyrtes	Hooded Vulture	CR	Ayum
monachus			
Psittacus erithacus	Grey Parrot	EN	Ayum
Picathartes	White-necked	VU	Ayum, Subim,
gymnocephalus	rockfowl		Bonsambepo
Bleda eximia	Green-tailed	NT	Ayum, Subim
	bristle-bill		

Lamprotornis	Copper-tailed	NT	Ayum, Subim
cuprecauda	glossy starling		
Rufous-winged	Illadopsis rufescens	NT	Subim/Ayum
Illadopsis			

Table 25: Reptile species of global conservation concern recorded across some of the reserves in the HIA

Species		Conservation Status	Site of Occurrence	
Common Name	Scientific Name	(IUCN)		
Home's Hinged Tortoise	Kinixys homeana	EN	Bia-Tano	
Serrated Hinged Tortoise	Kinixys erosa	VU	Asukese	
West African Dwarf Crocodile	Osteolaemus tetraspis	VU	Bia-Tano, Bonsambepo	

### **Annex 4 - Water quality Assessment**

Table 26: Physico-Chemical Water Quality Analysis

Sample ID	Tem p (°C)	Dissolve d Oxygen (mg/L)	Turbidi ty (NTU)	Conductivit y (μS/cm)	рН	Phosph ate (mg/L)	Nitrat e (mg/L )	Alkalini ty (mg/L)	Hardn ess (mg/L )
Ayum River 1	25. 9	3.44	46.3	153.1	6.5 5	1.39	0.4	32	52
Ayum River 2	25. 4	6.13	107	157.3	6.5 9	1.25	0.6	34	52
Aboabo	25. 4	5.02	44	162.1	6.5 6	1.18	0.4	38	76
Goa River	25. 6	4.29	37.7	85.9	6.5 2	1.36	1.0	20	44
Abrensene	24. 4	3.57	41.5	102.5	6.5 2	1.54	1.3	26	52
Bontwi	24. 9	2.4	188	93.2	6.5 6	1.46	<	18	36
Bia River	27. 3	2.8	24	128.3	6.5 7	1.75	0.4	28	52

(Source: Water Sample from Field Assessment, 2020)

Table 27: Total Coliform Analysis for Water bodies in the Study Area

Sample Water	Total C	.00ml (cfu)	Mean	
Ayum 1 (upper course)	2.4×10 <sup>7</sup>	2.3×10 <sup>7</sup>	2.4×10 <sup>7</sup>	2.36×10 <sup>7</sup>
Ayum 2 (Lower course)	9.3×10 <sup>8</sup>	9.0×10 <sup>8</sup>	9.2×10 <sup>8</sup>	9.19×10 <sup>8</sup>
Aboabo	4.3×10 <sup>6</sup>	4.0×10 <sup>6</sup>	4.0×10 <sup>6</sup>	4.1×10 <sup>6</sup>
Goa River	2.4×10 <sup>9</sup>	2.3×10 <sup>9</sup>	2.3×10 <sup>9</sup>	2.33×10 <sup>9</sup>
Abrensene	4.3×10 <sup>8</sup>	4.0×10 <sup>8</sup>	4.2×10 <sup>8</sup>	4.17×10 <sup>8</sup>
Bontwi River	2.9×10 <sup>9</sup>	2.9×10 <sup>9</sup>	2.9×10 <sup>9</sup>	2.9×10 <sup>9</sup>
Bia River	1.5×10 <sup>8</sup>	1.5×10 <sup>8</sup>	1.5×10 <sup>8</sup>	1.5×10 <sup>8</sup>

(Source: Water Sample from Field Assessment, 2020)

# Annex 5 - Ecologically and culturally Sensitive Areas in the HIA



Figure 12: A shrine in Ayum Forest Reserve belonging to natives of Ayomso



Figure 13: The Obuoho Shrine of the natives of Fawohoyeden located in the Subim Forest Reserve



Figure 14: A swamp pool in Compartment 21 of Bia-Tano Forest Reserve

Table 28: Ecologically sensitive habitats and areas within selected forest reserves in the HIA

Forest Reserve	Hill Sanctuary	Swamp	Cultural	Provenance/Convalescence
Asukese	Suafe Hill (Compartment 114, 139 and 139)	Pool (Compartment 152)	Apomasu Shrine (Compartment 152)	Compartment 29, 39, 54, 65, 87, 88, 96, 116,157 and 183
Ayum		Pool (Compartment 10)	Shrine (Compartment 36 and 47)	Compartment 19, 20 and 57
Bia Shelterbelt		Pool (Compartment 1, 8 and 14)		Compartment 3, 12, 21, 23 and 24
Bia Tano		Pool/swamp (Compartment 21, 58 and 99)		Provenance trial for Chrysophyllum spp. (Compartment 103 and 105) Provenance trial for Guibourtia ehie (Compartment 73 and 74)
Bosambepo	Compartment 24, 31, 32, 32A, 34, 35, 37, 38, 39, 40, 41-47			Aninigeria spp. trial (Compartment 76), Entandrophragma utile trial (Compartment 90)

Bonkoni	Pool		
	(Compartment		
	28)		
Subim	Pool	Shrine	
	(Compartment	(Compartment	
	89)	114)	

### **Annex 6 - Tree Species Densities in Cocoa Production Areas**

Table 29: Distribution of trees on farm according LBCs

Company	# of Individual trees	# of species	# of family
Transroyal Company Limited	733	68	32
Adwumapa Buyers	654	70	32
Nyonkopa	614	66	29
FEDCO	613	64	27
Olam Ghana Limited	545	64	29
ECOM	530	63	32
PBC	453	68	33
Kuapa	484	61	28

Table 30: Desirable and Undesirable non-cocoa tree species

Desirable Species		Undesirable Species	
Scientific name	Local name	Scientific name Local na	
Terminalia ivorensis	Emire	Musanga cecropioides	Odwuma
Terminalia superba	Ofram	Ceiba pentandra	Onyina
Milicia excelsa	Odum	Blighia sapida	Akye
Alstonia boonei	Nyamedua	Carapa procera	Sua-Bese
Pycnanthus angolensis	Otie	Cola gigantea	Watapuo

Table 31: List of flora species of global conservation concern and their abundance

Vulnerable species	Conservation Status (IUCN)	Abundance
Albizia ferruginea	VU	37
Antrocaryon micraster	VU	8
Entandrophragma angolense	VU	64
Entandrophragma candollei	VU	1
Entandrophragma utile	VU	1
Khaya grandifolia	VU	2
Khaya ivorensis	VU	17
Milicia regia	VU	98

Nauclea diderrichii	VU	2
Nesogordonia papaverifera	VU	50
Pterygota macrocarpa	VU	10
Sterculia oblonga	VU	7
Terminalia ivorensis	VU	68
Chrysophyllum albidum	NT	4
Lannea welwitschii	NT	56
Milicia excelsa	NT	86
Pouteria altissima	NT	8

Annex 7: List of approved and banned agro chemicals

TRADE NAME	ACTIVE INGREDIENT	PRE-HARVEST INTERVAL	RE-ENTRY INTERVAL	DOSAGE
AKATE MASTER	BIFENTRIN	21 DAYS	48 HRS	100 ML/ 11L of water
AKATE STAR 3 EC	BIFENTRIN	21 DAYS	48 HRS	20 ML/ 11L of water
ACTARA	Thiamethoxam	21 DAYS	48 HRS	17ML/11L of water
ACETA STAR	Acetamiprid&Bifenthrin	21 DAYS	48 HRS	120ML/11L of water

ACATI	Thiamethoxam	21 DAYS	48 HRS	20ML/11L of
	Imametnoxam	ZI DATS	46 RK3	
POWER				water
PRIDAPOD	IMIDACLOPRID	21 DAYS		20ML/11L of
			48 HRS	water
VIPER SUPER	INDOXACARB ANDACETAMIPRID	21 DAYS		105ML/11L of
			48 HRS	water
GALIL 300	IMIDACLOPRID AND BIFENTRIN	21 DAYS		13ML/11L of
			48 HRS	water
AF	CAPSAICIN	21 DAYS	48 HRS	200ML/11L
CONFIDENCE				of water
SIVANTO	FLUPYRADIFURONE	21 DAYS	48 HRS	40ML/11L OF
				WATER
NORMAX	ALPHA-CYPERMETHRIN	21 DAYS	48 HRS	52 ML/11L
150	TEFLUBENZURON			WATER
BUFFALO	ACETAPRIMID	21 DAYS	48 HRS	98ML/11L
SUPER				WATER
THODAN	LAMBDACYHALOTHRIN+ACETAMIPRID	21 DAYS	48 HRS	110ML/11L
SUPER				WATER
A1	IMIDACLOPRID	21 DAYS	48 HRS	20ML/11L
A1	INIDACLOFNID	ZIDAIS	4011113	WATER
CALLIFAN	BIFENTHRIN+ACETAMIPRID	21 DAYS	48 HRS	20ML/11L
SUPER	BII EIVITIMIV ACETAMII NID	ZIDAIS	701113	WATER
AKATE	THIAMETHOXAM	21 DAYS	48 HRS	20ML/11L
	THAVILTHOAAIVI	ZIDAIS	40111/3	WATER
GLOBAL		1		
RAGENT 200	FIPRONIL	21 DAYS	48 HRS	17ML/11L
				WATER

### **FUNGICIDES**

TRADE NAME	ACTIVE INGREDIENT	PRE- HARVEST INTERVAL	RE-ENTRY INTERVAL	DOSAGE
RidomilGold	CuprousOxide&Mefo noxam	21 DAYS	24 HRS (1 DAY)	1 Sachet/ 16L of water
Funguran-OH	CupricHydroxide	21 DAYS	24 HRS (1 DAY)	1 Sachet/ 16L of water
Metalm72WP	Metalxyl	21 DAYS	12 HRS (0.5 DAY)	1 Sachet/ 16L of water
Fungiki <b>I</b> 50WP	Metalxyl	21 DAYS	12 HRS (0.5 DAY)	1 Sachet/ 16L of water
Kocide2000	CupricHydroxide	21 DAYS	24 HRS (1 DAY)	1 Sachet/ 16L of water
CopperNordox75WG	CuprousOxide	21 DAYS	24 HRS (1 DAY)	1 Sachet/ 16L of water
Champion	CupricHydroxide	21 DAYS	24 HRS (1 DAY)	1 Sachet/ 16L of water

SidalcoDefender	DicopperChroride	21 DAYS	24 HRS (1 DAY)	
	trihydroxide,SC			150ML/ 16L of
				water
Fantic	Benalaxyl	21 DAYS	24 HRS (1 DAY)	1 Sachet/ 16L of
	M+Copper(I)Oxide			water
Forum R	homorph + 400 g/kg	21 DAYS	24 HRS (1 DAY)	1 Sachet/ 16L of
	Со			water
Vamos 500SC	500 g/L Fluazinam	21 DAYS	24 HRS (1 DAY)	
				75ML/ 16L of
				water
Banjo Forte 400	methomorph + 200	21 DAYS	24 HRS (1 DAY)	
SC	g/L			75ML/ 16L of
				water
Royal Cop 50WP	50% Copper (II)	21 DAYS	24 HRS (1 DAY)	
	hydroxide			1 Sachet/ 16L of
				water
Delco 75WP	75 % Cupper (I)	21 DAYS	24 HRS (1 DAY)	
	oxide			1 Sachet/ 16L of
				water

# **FERTILIZERS GRANULAR (ORGANIC)**

TRADE NAME	ACTIVE INGREDIENTS	DOSAGE
Asaasewura	NPK 0-22-	3 Bags/acre
	18+9CaO+75+MgO	
Cocofeed	NPK 0-30-20	3 Bags/acre
Cocoa Master	NPK-1-21-	3 Bags/acre
	19+9CaO+65+6MgO	

	+18	
Dua Pa	NPK 3-25-18-	3 Bags/acre
	7CaO+45+6MgO+0. 3(B+Zn)	
Ferta Agra Cacao Sup	NPK 3-21e20+10CaO+55+5Mg	3 Bags/acre
	O+0.5(B+Zn)	
So Aba Pa	NPK 4-22-	3 Bags/acre
	18+4CaO+45+5MgO	
	+0.5B+0.2Zn	
Adom Cocoa Fertilizer	NPK2-23- 18+8	3 Bags/acre
	CaO+6SO3+6MGO	
	+0.5ZN+0.5B	
Adehye Cocoa Fertiliz	NPK2-23- 18+8 eCaO+6SO3+6MGO	3 Bags/acre
	+0.5ZN+0.5B	
Sidalco	NPK 6:0:20 + Trace elements (Mg, Fe,	21 DAYS
	Mn,Cu,Zn)	
Lithovit	Urea+Carbonates of	21 DAYS
	Ca and Mg+Trace elements	

# **List of banned agro-chemicals**

GAMALIN 20 (DDT)

UNTENT

COCOSTAT

**KABAMALT** 

**PARAQUATS** 

### **Banned pesticides**

- 1. 2,4,5-T and Its salts and esters
- 2. Aldrin
- 3. Binapaeryt
- 4. Cantalo
- 5. Chlordane
- o Clordinciorn
- 7. Chlorobenzilate
- 8. Dichlorodiphenyitrichloroethane(DDT)
- 9. Dieldrin

- 10. Dinoseb and its calts and esters
- 11. Dinitro-orthocresol (DNOC) and its salts (such as ammonium salt, potassium salt and sodium salt)
- I2. Endria
- 13. HCH (aixed isomere)
- 14. Heptachlos
- 15. Hcxachlorobenxene
- 16. Parathion
- 17. Pentachlorophenol and its salts and esters
- 18. Toxaphene
- 19. Mirex
- 20. Methamidophos (Soluble Iquid formulations of the substance that exceed 600 g active ingredient/I)
- 21. Methyl-parathion (emulsifiable concentrates (EC) with at or above 19.5% active ingredient and dusts at or above 1.5% active ingredient)
- 22. Monocrotophos (Soluble liquid formulations of the substance that exceed 600 g active ingredient/D
- 23. Parathion (all formulations aerosols, dustable powder (DP), emulsifiable concentrate (EC), granules (CB) and wettable powders (WP) of this substance are included, except capsule suspendions (CS))
- 24. Mosphamidon (Soluble liquid formulations of the substance that exceed 1000 1 active ingredient/I)